Egyptian Journal of Aquatic Biology & Fisheries Zoology Department, Faculty of Science, Ain Shams University, Cairo, Egypt. ISSN 1110 – 6131 Vol. 24(5):111 – 124 (2020) www.ejabf.journals.ekb.eg



The effects of nesting ground temperatures on incubation and hatchability of loggerhead turtle *Caretta caretta* inhabiting the Mediterranean Sea Coast, Libya

Aldoushy Mahdy^{1,*}, Amani F. A. Ahmed², Mahmoud Y. M. Idris², Ibrik M. A. Mohamed², Mohamed A. A. Samie², Alaa A. M. Mayof², Saadi A. B. Emgower², Rashad E.M. Said¹

Zoology Department, Faculty of Science, Al-Azhar University, Assiut Branch, 71524 Assiut, Egypt.
 Department of Marine Resource, Faculty of Natural Resource, Tobruk University, Libya

*Corresponding Author: aldoushy@gmail.com; aldoushy@azhar.edu.eg

ARTICLE INFO

Article History: Received: July 2, 2020 Accepted: July 17, 2020 Online: July 20, 2020

Keywords:

Loggerhead turtle; *Caretta caretta*; temperature; hatchability; nesting ground, Mediterranean Sea; Libya

ABSTRACT

Few studies were conducted on the long-term effect of temperature on loggerhead turtle Caretta caretta nesting ground and hatchability especially on the eastern coast of Libya. The period of turtle eggs' incubation and their hatchability are heavily influenced by the ambient environmental factors. Temperatures have gained world attention in the last decades. The current study discusses the profile habitat temperatures (air, water, and nesting ground) of C. caretta during the breeding season from June to August 2019. In addition, rainfall and moisture were assessed to address and predict the factors threatening this biotope. The current study has revealed that the two studied sites (Al-Qurdaba and Umm-Alfraes shores) differed significantly in the ecological criteria from one month to another. Also, the percentages of hatchability differed in relevant to these criteria. Because climate change is an important threat to most poikilothermic animals worldwide, this study provided background information that should be considered in predicting models about the potential effects of global warming on the success of nesting in the eastern Mediterranean Sea coast of Libya.

INTRODUCTION

Sea turtles are migratory and geographically dispersed animals. Six of the seven marine turtle species worldwide have been identified as threatened with extinction (IUCN, 2018). The loggerhead turtle *Caretta caretta* is widely distributed in the tropical and temperate regions (Kamezaki *et al.*, 2003 and Limpus and Limpus, 2003). *C. caretta* faces different threats during its life cycle, such as loss or alterations of nesting grounds, predation, ingestion of marine debris, environmental contamination, diseases, and interactions with various fisheries activities (Witherington, 2003). The Mediterranean is frequented by large numbers of loggerhead turtles (Carreras *et al.*, 2011; Haddoud and Gomati, 2011 and Clusa *et al.*, 2014). Libya has more than 1000 km of sandy coastline that are suitable for loggerhead turtle nesting (Haddoud and

ELSEVIER DOA

IUCAT

Indexed in Scopus



Gomati, 2011). The old information regarding loggerhead turtle nesting at Libyan coast dates back to 20 years ago (**Armsby, 1980**). This basin is one of the most heavily exploited for recreational or industrial activities worldwide. Each year, tens of thousands of loggerhead turtles are accidentally injured because of the interaction with human activities (**Casale and Margaritoulis, 2010**).

Temperature is the dominant environmental factor affecting sea turtle nests, as they play a direct role in the egg incubation period (Spotila and Standora, 1985). Successful incubation in sea turtles occurs in a temperature range from 26°C to 33°C (Miller et al., 2003). Sea turtle eggs need adequate sand humidity, salinity, respiratory gases, and temperature for normal development, which can only be supplied by their local environment (Ackerman, 1997). On the other hand, extreme low and high incubation temperatures affect hatchability and increase self-righting times, hatchling locomotors performance and post-hatching growth (Fisher et al., 2014; Booth, 2017). Several works have assessed the distribution of sea turtle nesting in the Mediterranean (Casale and Margaritoulis, 2010; Haddoud and Gomati, 2011; Casale and Mariani, 2014; Stokes et al., 2015 and Almpanidou et al., 2016). Given that sea turtles, and especially loggerheads, may potentially lay egg clutches throughout the Mediterranean, ranging from high density to scattered nesting activity, defining the Mediterranean nesting sites according to their relative importance is useful. Neither abundance nor density alone can capture the real importance of a nesting site. Most works done on loggerhead turtle in Libya were at west coast (Jribi et al., 2013).

In addition to the global warming, the predators potently control the process of loggerhead turtle laying eggs and hatchability in the Libyan coast (**Haddoud and Gomati, 2011**). The main objective of this study was to determine whether elevated temperatures affect the incubation period, the hatchability and the percentage of *C. caretta* nesting. Moreover, we aimed to address a good approach for future management plans for the threatened loggerhead turtle populating eastern Mediterranean Sea coat of Libya.

MATERIALS AND METHODS

1. Study Areas

A: Al-Qurdaba Shore

Al-Qurdaba shore is located in Al-Owainat Reserve (32 °. 17'. 44" N, 23 °. 47'. 39" E) about 55 km west of Tobruk. Its length about 3 km and its width is about 1.5 km, with no natural shading on the shore (Fig.1 A&B). This shore is considered an important site for the nesting of loggerhead sea turtle.

B : Umm-Alfraes Shore

Umm-Alfraes shore is located in Al-Tamimi area (32 °. 25'. 18.5" N, 23 °. 05'. 17.9" E), 100 km west of Tobruk (Fig. 1C&D). This shore is about 2 km long, its width is about 1km and it is one of the important points that turtle heads to lay their eggs.

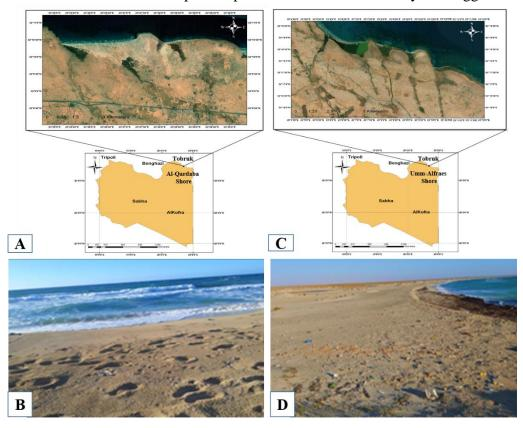


Fig. 1. Study sites at the Mediterranean Sea of Libyan: Al-Qurdaba Shore (A: Map & B: photograph) and Umm-Alfraes Shore (C: Map & D: photograph).

2. Shore Survey and Data Collection (Fig. 2)

The study started with the nesting season beginning from the end of May until the end of August 2019. During the time of the nesting season the two sites were daily surveyed, track was counted and nesting activities were recorded during the period from morning (6:00) till evening (18:00). Nesting activities were classified to true track (when turtle laid eggs), false track (if the turtle dug but didn't lay egg), U-track (turtles have journeyed a shore, but back to Sea without nesting) and C-track (old tracks, did not end with a nest). For each true nest, the eggs number was counted, the distance of the nest from the high tide line was measured, and also the depth of the nest was measured. The nest was then observed until it hatched, and then the time of incubation was calculated, the percentage of hatcheries success, and the percentage of success egg calculated (Fig. 2 C&D). Temperature (°C) was measured for the sea water surface, air and sand. Sand temperature was measured daily at three depths of true turtle nest (0 cm, 5 cm and 35 cm) from (13:00 to 14.00 o'clock) using thermometer. Sand moisture (humidity %) was measured in the field according to **Sukandar** *et al.* (2020). Measurement of rainfall (mm)

was obtained from the nearby Tobruk Metrological Station. Data about different threats for loggerhead turtles in both sites were recorded.

3. Statistical Analysis.

The collected data was statistically analyzed using SPSS (V. 20). By using the statistical program the following quotation and relations were concluded: means \pm SD, Analysis of Variance (ANOVA), the Multiple Range Comparisons (Least Significant Difference; LSD) was selected from Post Hoc window, Pearson correlation coefficients were applied in the present data. Probability values of <0.05 and <0.01 were defined as significant throughout the current work. Statistically non-significant, significant and highly significant outputs were accompanied by symbols ^{NS}, ^a and ^{aa}, respectively.




Fig. 2. Loggerhead turtle true track (A), Nest protecting cag at Al-Qurdaba Shore (B), Eggs counting at Umm-Alfraes shore (C), Loggerhead hatchling (D), and adult (E).

RESULTS

1. Loggerhead Turtle Caretta caretta Threats

During the current monitoring, different tracks were counted (Fig. 2A). The loggerhead turtle *C. caretta* is facing many threats at its natural environments, particularly on the nesting grounds. During the current study, we recorded the natural predators including crab, red foxes (*Vulpes vulpes*), and golden jackal (*Canis anthus*) threating not only the hatchlings but also the eggs. Cages have been made to protect turtle

nests from predators during the nesting season (Fig. 2B). In addition, the presence of fishing boats, scattered garbage, wood, plastics make the female turtle to lose their proper nesting behavior. Consequently, many females were found turned to sea after searching for a suitable nest without eggs laying. At Al-Qurdaba shore, 4 nests were predated, plus 5 false nests, 8 (U-tracks) and 6 (C-tracks) were recorded. Regarding Umm-Alfraes shore, the false nests were 11, i.e. more than twice than those of Al-Qurdaba shore, in addition to 2 predated nests, 15 U-tracks and 11 C-tracks that were all recorded (Table 1). In the current study, some turtle observed had fractures in their carapace (Fig. 2E), possibly as a result of predation or an accident with fishing boats.

2. Biology of the Loggerhead Nests

At Al-Qurdaba shore only one true nest was found. It contained 92 eggs that were incubated for 67 days and the hatch percent was 11% (Table 2). At Umm-Alfraes shore, 4 true nests were found, having a total number of 463 eggs, with an average count of 100-132 eggs (Table 2, Fig. 2C). Unfortunately, about 65 eggs of the counted nests were broken at Umm-Alfraes shore. Despite this, Umm-Alfraes shore exhibited a variety of hatchability rates (Fig. 2D) that ranged from 38% to 62%. The distances of the nests from the shore line was 10 m and 15-20 m at Al-Qurdaba and Umm-Alfraes shore, respectively (Table 2). The nests depths ranged from 34-49 cm at Umm-Alfraes and 42 cm at Al-Qurdaba (Table 2). The eggs incubation period for the four nests at Umm-Alfraes were (Nest 1F= 56, Nest 2F= 57, Nest 3F= 56 and Nest 4F= 67 days) (Table 2).

 Table 1. Nesting tracks activity at the two nesting sites Al-Qurdaba Shore and Umm-Alfraes

 Shore.

Sites	True Nest	False Nest	Predated Nest	U-Track	C-Track
Al-Qurdaba Shore	1	5	4	8	6
Umm-Alfraes Shore	4	11	2	15	11

Alfraes Shore.							
	Sites						
Data collected	Al-Qurdaba Shore	Umm-Alfraes Shore					
True Nest (Code)	Nest Q	Nest 1F	Nest 2F	Nest 3F	Nest 4F		
Distance to Shore Line (m)	۱.	۲.	17	1 Y	10		
Nest Depth (cm)	٤٢	٤٦	٤.	٤٩	٣٤		
Eggs Laying Date (June)	10	15	18	21	23		
Eggs Hatching Date (August)	١٦	10	14	16	29		
Incubation Period (day)	<i>٦</i> ٧	०٦	٥V	०٦	7.2		
N of Eggs/True Nest	92	100	120	132	111		
N of Broken Eggs	12	12	4	36	13		
N of Unfertilized Eggs	22	0	0	12	0		
N of Fertilized eggs	58	88	116	84	98		
N of Hatch Eggs	10	52	46	64	69		
Hatch Eggs %	11%	52%	38%	49%	62%		

 Table 2. True nest data of loggerhead turtles in the two sites, Al-Qurdaba Shore and Umm-Alfraes Shore.

3. Ecology of the Nesting Ground

the loggerhead turtle *C. caretta* started to lay their eggs between the 10th to the 23rd of June, 2019, when one nest (protected) was recorded out of 4 nests that were preyed in the Al-Qurdaba shore, and 4 (protected) out of 6 nests were preyed in Umm-Alfraes (Table 2). The daily mean air temperature in Al-Qurdaba shore was 28.9 ± 2.2 °C, and 29.4 ± 3.4 °C in Umm-Alfraes shore (Table 3). The average of sand temperatures at the surface were 30.8 ± 2.2 °C and 31.4 ± 3.4 °C in Al-Qurdaba and Umm-Alfraes shores, respectively (Table 3). The sand humidity's were $7.9\pm\%.\%$ and $0.2\pm1.\%$ % in Al-Qurdaba shore and Umm-Alfraes, respectively (Table 3). The mean values of rainfall at Al-Qurdaba shore and Umm-Alfraes shore were 4.4 ± 1.1 mm and 2.8 ± 0.3 mm, respectively (Table 3). The water and nest temperatures at different depths were correlated strongly (with the ambient air temperatures (\mathbf{R}^2 between 0.52-0.94) (Fig. 3 A-D).

Table 3. Means \pm SD of physical parameters recorded from the two investigated sites, Al-Qurdaba shore and Umm-Alfraes shore during the period of study.

Parameter (unit)	Sites			
	Al-Qurdaba	Umm-Alfraes		
Air Temp. (°C)	28.9±2.2	29.4±3.4		
Sand (0cm) Temp. (°C)	30.8±2.2	31.4±3.4		
Sand (5cm) Temp. (°C)	30.9±2.0	30.9±2.0		
Sand (35cm) Temp. (°C)	31.7±3.0	31.7±3.0		
Sand humidity (%)	۲. <u>۷±</u> ۳.۲	0.2±1.٣		
Rainfall (mm)	$4.4{\pm}1.1$	2.8 ± 0.3		

4. Pre-Hatching Ecology

In Al-Qurdaba, the loggerhead turtle laid their eggs in the 10^{th} of June and the eggs hatched in the 16^{th} of August 2019 (Table 2). The four turtles in Umm-Alfraes laid the eggs in 15, 18, 21, and 23^{rd} of June, and the eggs start to hatch in the 10^{th} , 14^{th} , 16^{th} and 29^{th} of August (Table 2). The result of temperature (one week before hatching) of air, water and nesting sand increased. In contrast, rainfall and sand humidity decreased (Table 4). Air temperature fluctuated from 30.6 ± 0.7 °C at Al-Qurdaba to 31.0 ± 1.6 °C & 31.3 ± 1.4 °C at Umm-Alfraes (Table 4). Responding to this, water and nest temperatures also increased remarkably. At 35 cm nest depth, the mean temperature reached 31.4 ± 1.7 °C at Al-Qurdaba and ranged from 32.0 ± 2.1 °C, (in Nest 4F) to 33.9 ± 2.3 °C (in Nest 2F) at Umm-Alfraes (Table 4). Sand humidity was 6.0 ± 0.1 % at Al-Qurdaba, and ranged from 4.7 ± 0.1 % to 6.1 ± 0.1 % at Umm-Alfraes. Rainfall was recorded as 4.0 ± 0.5 mm at Al-Qurdaba and 1.6 ± 0.6 mm at Umm-Alfraes (Table4).

Nes	sts Cod	le	Nest (Q)	Nest (1F)	Nest (2F)	Nest (3F)	Nest (4F)
e	q	35 cm	31.4 ± 1.7	33.4±2.2	33.9±2.3	33.4±1.0	32.0±2.1
atun	Sand	5 cm	32.9±1.8	31.7±3.0	۳۲.0±2.0	32.9±2.0	31.9±0.8
era C)	01	0 cm	32.6±1.4	33.4±2.3	۳۳.0±1.2	۳۳.0±2.0	32.1±0.3
Temperature °C)	۱ ا	Water	$25.6{\pm}1.0$	26.3±0.9	$26.4{\pm}1.2$	26.6±2.2	25.1±1.7
		Air	30.6±0.7	31.3±1.4	31.1±3.0	31.1±0.9	31.0±1.6
Sand humidity %		$6.0{\pm}0.1$	6.1±0.12	4.7 ± 0.1	6.1±0.1	5.0 ± 0.0	
Rainfall (mm)		4.0±0.5		1.6	±0.6		

Table 4. Means \pm SD of physical parameters recorded during one week before hatching

from the two investigated sites (Q= Al-Qurdaba Shore, F= Umm-Alfraes Shore).

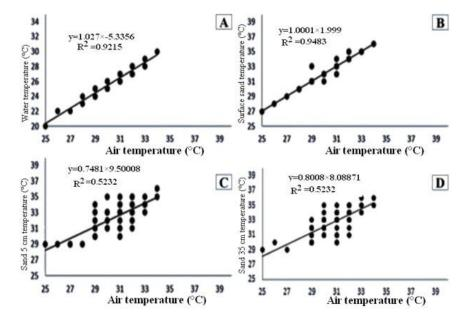


Fig. 3. Relationship between air and water temperatures (A); air and surface sand temperatures (B); air and 5cm sand temperatures (C); and air and 35 cm sand temperatures (D); during the period of study.

5. Monthly Fluctuation of Ecological Factors

To test the monthly changes of temperatures, rainfall and sand humidity, Least Significant Differences LSD was performed (Table 5) for each site separately. At the two shores, air, water and sand (surface, 5 cm and 35 cm depth) temperatures differed significantly (P<0.01) between June-July and June-August (Table 5). Rainfall and sand humidity differed significantly between July & August (P<0.05) (Table 5).

Deremators (unit)	Al-Qurdaba Shore						
Parameters (unit)	June & July	June & August	July & August				
Air Temp. (°C)	-2.46 ^{aa} , P=0.00	-2.69 ^{aa} , P=0.00	-0.22 ^{NS} , P>0.05				
Water Temp. (°C)	-1.70 ^{aa} , P=0.00	-1.83 ^{aa} , P=0.00	-0.13 ^{NS} , P>0.05				
Sand (0cm) Temp. (°C)	-2.20 ^{aa} , P=0.00	-2.69 ^{aa} , P=0.00	-0.49 ^{NS} , P>0.05				
Sand (5cm) Temp. (°C)	-1.86 ^{aa} , P=0.00	-2.82 ^{aa} , P=0.00	-0.95 ^{aa} , P=0.01				
Sand (35cm) Temp. (°C)	-2.50 ^{aa} , P=0.00	-2.32 ^{aa} , P=0.00	0.17 ^{NS} , P>0.05				
Sand humidity %	0.06 ^{NS} , P>0.05	0.16 ^{NS} , P>0.05	0.10 ^{a,} P <0.05				
Rainfall (mm)	2.33 ^{NS} , P>0.05	2.66 ^{NS} , P>0.05	0.33 ^a , P < 0.05				
	Umm-Alfraes Shore						
Air Temp. (°C)	-4.16 ^{aa} , P=0.00	-4.26 ^{aa} , P=0.00	-0.10 ^{NS} , P>0.05				
Water Temp. (°C)	-3.48 ^{aa} , P=0.001	-2.80 ^{aa} , P=0.005	0.67 ^{NS} , P>0.05				
Sand (0cm) Temp. (°C)	-4.26 ^{aa} , P=0.00	-4. 05 ^{aa} , P=0.00	0.21 ^{NS} , P>0.05				
Sand (5cm) Temp. (°C)	-2.21 ^{aa} , P=0.00	-3.06 ^{aa} , P=0.00	-0.85 ^a , P=0.02				
Sand (35cm) Temp. (°C)	-3.43 ^{aa} , P=0.00	-3.21 ^{aa} , P=0.00	0.21 ^{NS} , P>0.05				
Sand humidity %	0.28 ^{NS} , P>0.05	0.04 ^{NS} , P>0.05	0.21 ^a , P < 0.05				
Rainfall (mm)	1.00 ^{NS} , P>0.05	-0.35 ^{NS} , P>0.05	-1.35 ^{a,} P <0.05				

 Table 5. LSD multiple comparison of mean physical at the two studied sites, Al-Qurdaba Shore and Umm-Alfraes Shore.

^{aa}: The mean difference is significant at the 0.01 levels

^a: The mean difference is significant at the 0.05 levels

^{NS}: The mean difference is not significant

6. Nesting Ground and Hatchability

The hatchability of the loggerhead turtle has been affected adversely with sand temperature, rainfall, sand humidity and nest depth. At a nest depth of 5 and 35 cm, the hatched eggs correlated negatively with sand temperatures (r=-0.62, P<0.01 at 5cm) and (r=-0.58, P<0.01 at 35cm), respectively (Table 6). Furthermore, increased sand temperatures, rainfall (r=-0.54, P<0.01), sand humidity (r=-0.73, P<0.01) and nest depth (r=-0.39, P<0.05) deteriorated the hatchability (Table 6). In contrast, the farther the nest from the shore line the greater the hatchability encountered (r=0.43, P=0.01) (Table 6). The incubation period of the loggerhead turtle affected adversely with sand temperature especially at nest depth of 35cm (\mathbf{R}^2 =-0.91) (Fig. 4A), in the same manner as the increase of sand humidity near the Sea shore line did (\mathbf{R}^2 =-0.66) (Fig. 4B).

Table 6. Correlation coefficients between hatch % and sand temperature at 5cm &35cm, rainfall, sand humidity nest depth and distance from Shore Line (DFSL).

	Hatch %						
Correlation	Sand T	Sand T	Rainfall	Sand	Nest depth	DFSL	
	(5 cm)	(35 cm)	(mm)	Humidity%	(35 cm)	(m)	
(r)	-•.62 ^{a a}	-•.58 ^{aa}	-•.54 ^{aa}	-•.73 ^{aa}	-0.39 ^a	0.43 ^{aa}	
(Sig.)	000	0.001	0.002	000	0.037	0.018	

^{aa}: The mean difference is significant at the 0.01 levels

^a: The mean difference is significant at the 0.05 levels

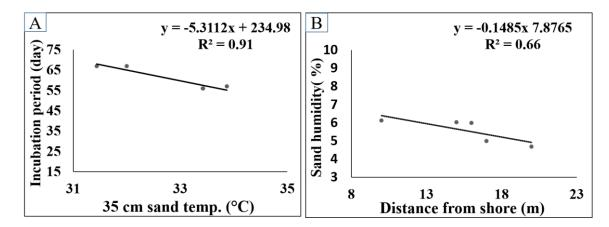


Fig. 4. Relationship between eggs incubation period and nest temperature at 35cm (A) and relationship between sand humidity and distance of nest from shore (B), at one week before hatching.

DISCUSSION

Marine turtles are facing rapid decline during the last decades, due to environmental changes and human activities. Habitat perturbation is an issue which has received little attention. About 86% decline of turtles nesting ground have been reported annually (Mortimer and Donnelly, 2007 and IUCN, 2018). This destruction in the natural environment is likely attributed to the degradation of nesting shores, intensive fishing, boating, wastes including plastic bags, empty bottles, wooden pieces, oxidized metallic substances, garbage and oil debris (Meylan and Redlow, 2006 and El Kafrawy et al., 2018). During the present investigation, the several false nests, tracks of different shapes, in addition to the predated nests present at both areas of study. This alteration is one of the factors responsible for population loss may be related to the extremely high predatory percentages. In the current study, different predators have been recorded including crabs, fox, and Jackal. The same finding in the Libyan coast was reported previously by Haddoud and Gomati (2011). There are few studies conducted on the Mediterranean coasts about the physical characteristics of sea turtle nesting shore, for example (Türkozan et al., 2003). Several studies pointed to the climate change as serious threat to species that demonstrate temperature-dependent sex determination, including marine turtles (Butt et al., 2016). The current findings provide important clued regarding that changes in air temperatures will lead to increased variations in sand temperatures and hence the nest temperature, which was directly related to the decrease in sea turtle hatchability. This rise in temperature was the cause of small fluctuations in the incubation period. On the other hand, higher nest temperatures are often associated with lower hatchability in reptiles, due to the increased metabolic rate, reducing the length of the incubation period and the amount of egg yolks that can be converted to hatching tissues (Hawkes et al., 2009 and Booth and Evans, 2011). Laboratory experiments showed that sea turtle eggs fail to hatch upon brooding

under 24°C or above 34°C (Usategui-Martín *et al.*, 2019). Likewise, high sand temperatures above 32°C in sea turtle nests increased the mortality ratios for small-headed turtles (Matsuzawa *et al.*, 2002). In the current study, the mean temperature (Table 1) of the sand in the week before hatching was around 32°C, and this degree is an accurate indication of hatchability and lie on the optimal temperature of nesting threshold (Maulany, 2013). At Al-Qurdaba and Umm-Alfraes shore, the rates of hatching and conservative appearance gave an evidence that the most hatching-limiting environmental factors were the unbalanced temperatures. The current results (Fig. 3 B-D) indicated that the sand temperature was significantly correlate to air temperature (\mathbb{R}^2 from 0.52 to 0.94). The current study (Fig. 4A) also exhibited that the incubation period of eggs decreased with the increasing nest temperatures ($\mathbb{R}^2 = 0.90$).

Consequently, the high air temperatures led to higher sand temperatures and higher nest temperatures, as also recorded by **Girondot and Kaska**, (2015). On the other hand, the warming of the sand threshold temperatures is the main signal that young turtles use to determine the appropriate timing for the nest to appear **Drake and Spotila (2002)**. During the last decades, global warming has gained cosmopolitan attention. The severity of the risks to regional sea turtles due to climate change will depend largely on their ability to adapt to changing conditions. Sand humidity is also a signal for nest success due to the fact that when sand moisture is above 8%, either too low or no hatchability occurred (**Yalçın-Özdilek** *et al.*, 2007). The female turtles are known to discriminate between nesting grounds and select the suitable ones. We could identify a negative correlation (Table 6) between sand humidity and nesting success in the current study (r=- \cdot .73, *P*<0.01). In fact, sand humidity (Fig. 4B) correlated negatively with distance of nest from the shore line (\mathbb{R}^2 =0.65), and this may be due to the decreasing water spray and leaching toward the above coastal sand and vice versa.

CONCLUSION

The present study attempted to address current gaps in the knowledge surrounding sensitivity of loggerhead turtle *Caretta caretta* to global warming changes. The current work elucidated the impact of temperature in relevant to hatchability and incubation. In addition, the position of nests, the presence of predators and the alteration of nesting ground were reported here as factors affecting the success of incubation and hatchability. Consequently, we recommend to carry out more studies to gather and demonstrate demographic data for population modelling to conserve sea turtles in general and loggerhead turtles in particular. While Libyan coast is a shelter and a vital ground of nesting, more attention is required to manage and maintain this biotope.

ACKNOWLEDGMENT

Our great appreciation to Mr. Nasser Mahmoud for his assistance in sampling and facilities he provided during this study. Our deep thanks to Prof. Dr. Samy A. Saber, Faculty of Science, Al-Azhar University, Egypt; and Prof. Dr. Khaled Mohammed-Geba, Menoufia University, Egypt for their scientific revision and constrictive critics. Moreover, we would like to express our deep appreciation to Mr. Eslam El-Sadek, Environmental Researcher, Red Sea Protectorates, Egypt for providing methods and inspiring discussions related to this topic.

REFERENCES

- Ackerman, R.A. (1997). The Nest Environment and the Embryonic Development of Sea Turtles. CRC Press, pp. 83-106.
- Almpanidou, V.; Schofield, G.; Kallimanis, A.S.; Türkozan, O.; Hays, G.C. and Mazaris, A.D. (2016). Using climatic suitability thresholds to identify past, present and future population viability. Ecological Indicators, 71:551-556.
- Armsby, J.K. (1980). Koufnational park marine survey final report: Apr–July 1980 ACSAD.
- **Booth, D.T.** (2017). Influence of incubation temperature on sea turtle hatchling quality. Integrative Zoology 12: 352-360.
- **Booth, D.T. and Evans, A.** (2011). Warm water and cool nests are best. How global warming might influence hatchling green turtle swimming performance. PloS one 6, e23162.
- Butt, N.; Whiting, S. and Dethmers, K. (2016). Identifying future sea turtle conservation areas under climate change. Biological Conservation ,204: 189-196.
- Carreras, C.; Pascual, M.; Cardona, L.; Marco, A.; Bellido, J.J.; Castillo, J.J.; Tomas, J.; Raga, J.A.; Sanfelix, M.; Fernandez, G. and Aguilar, A. (2011). Living together but remaining apart: Atlantic and Mediterranean loggerhead sea turtles (*Caretta caretta*) in shared feeding grounds. The Journal of heredity, 102: 666-677.
- **Casale, P. and Margaritoulis, D.** (2010). Sea turtles in the Mediterranean Sea: distributions, threats and conservation priorities. IUCN, Gland.
- Casale, P.and Mariani, P. (2014). The first 'lost year' of Mediterranean sea turtles: dispersal patterns indicate subregional management units for conservation. Marine Ecology Progress Series, 498: 263-274.
- Clusa, M.; Clusa, M.; Carreras, C.; Carreras, C.; Pascual, M.; Pascual, M.; Gaughran, S.J.; Gaughran, S.J.; Piovano, S.; Piovano, S.; Giacoma, C.; Giacoma, C.; Fernández, G.; Fernández, G.; Levy, Y.; Levy, Y.; Tomás, J.;

Tomás, J.; Raga, J.A.; Raga, J.A.; Maffucci, F.; Maffucci, F.; Hochscheid, S.; Hochscheid, S.; Aguilar, A.; Aguilar, A.; Cardona, L.; Cardona, L. (2014). Fine-scale distribution of juvenile Atlantic and Mediterranean loggerhead turtles (*Caretta caretta*) in the Mediterranean Sea. Marine Biology, 161: 509-519.

- **Drake, D.L. and Spotila, J.R.** (2002). Thermal tolerances and the timing of sea turtle hatchling emergence. Journal of Thermal Biology, 27: 71-81.
- El Kafrawy, S.B.; Said, R.E.M.; Saber, A.S.; Soliman, M.A. and Al Attar, N.M. (2018). Using remote sensing and geographic Information system to assess the status of the nesting habitat of hawksbill turtles (*Eretmochelys imbricata*): At Big Giftun Island, Red Sea, Egypt. The Egyptian Journal of Remote Sensing and Space Sciences, 23(1):77-87.
- Fisher, L.R., Godfrey, M.H. and Owens, D.W. (2014). Incubation Temperature Effects on Hatchling Performance in the Loggerhead Sea Turtle (*Caretta caretta*). PLoS ONE 9(12): e114880. https://doi.org/10.1371/journal.pone.0114880.
- **Girondot, M. and Kaska, Y.** (2015). Nest temperatures in a loggerhead nesting beach in Turkey is more determined by sea surface than air temperature. Journal of Thermal Biology, J47: 13-18.
- Haddoud, D.A. and Gomati, H.M.E. (2011). A general assessment of marine turtle nesting activity on the Libyan saline coast. Springer Netherlands, Dordrecht, pp. 53-58.
- Hawkes, L.A.; Broderick, A.C.; Godfrey, M.H. and Godley, B.J. (2009). Climate change and marine turtles. Endangered Species Research ,7: 137-154.
- **IUCN, (2018).** IUCN Red list of Threatened Species. Available online: http://www.redlist.org. Consulted on 17 June 2018.
- Jribi, I.; Hamza, A.; Saied, A. and Ouergui, A. (2013). Sex ratio estimations of loggerhead marine turtle hatchlings by incubation duration and nest temperature at Sirte beaches (Libya). Scientia Marina, 77: 617-624.
- Kamezaki, N.; Matsuzawa, Y.; Abe, O.; Asakawa, H.; Fujii, T.; Goto, K. and Hagino, S. (2003). Loggerhead turtles nesting in Japan. In Loggerhead Sea Turtles, pp. 210 –217. Ed. by A. B. Bolten, and B. E. Witherington. Smithsonian Books, Washington, DC. 352 pp.
- Limpus, C.J. and Limpus, D.J. (2003). Loggerhead turtles in the Equatorial and Southern Pacific Ocean: A species in decline. Loggerhead Sea Turtles. Smithsonian Books, Washington. pp.199–209.
- Matsuzawa, Y.; Sato, K.; Sakamoto, W. and Bjorndal, K. (2002). Seasonal fluctuations in sand temperature: effects on the incubation period and mortality of loggerhead sea turtle (*Caretta caretta*) pre-emergent hatchlings in Minabe, Japan. Marine Biology, 140: 639-646.

- Maulany, R.I. (2013). The nesting biology, ecology, and management of the Olive Ridley Turtle (*Lepidochelys olivacea*) in Alas Purwo National Park, Banyuwangi (East Java), Indonesia. phD Thesis, School of Geography, Planning & Env Mangement, The University of Queensland.
- Meylan, A. and Redlow, A. (2006). *Eretmochelys imbricata* hawksbill turtle. Biology and Conservation of Florida Turtles, Chelonian Research Monographs, 3:105-127.
- Miller, J.D.; Limpus, C.J. and Godfrey, M.H. (2003). Nest site selection, oviposition, eggs, development, hatching and emergence of Loggerhead Turtles. Pp. 125–143. In Ecology and Conservation of Loggerhead Sea Turtle. Bolten, A.B., and B.E. Witherington (Eds.). University Press of Florida, Gainesville, Florida, USA.
- Mortimer, A.J. and Donnelly, M. (2007). IUCN Red List status assessment, Hawksbill Turtle (*Eretmochelys imbricata*). The Journal of 20th Century Contemporary French Studies.
- **Spotila, J.R. and Standora, E.A.** (1985). Environmental constraints on the thermal energetics of Sea Turtles. Copeia, 1985: 694.
- Stokes, K.L.; Broderick, A.C.; Canbolat, A.F.; Candan, O.; Fuller, W.J.; Glen, F.; Levy, Y.; Rees, A.F.; Rilov, G.; Snape, R.T.; Stott, I.; Tchernov, D. and Godley, B.J. (2015). Migratory corridors and foraging hotspots: critical habitats identified for Mediterranean green turtles. Diversity and Distributions, 21: 665-674.
- Sukandar, S.; Khalwatu, M.; Rahman, M.A. and Abidin, Z. (2020). Design of automatic eggs hatchery as preservation of turtle in coastal of East Java. E3S Web of Conferences, pp. 01002.
- Türkozan, O.; Ilgaz, Ç.; Taskavak, E. and Özdemir, A. (2003). Hatch rates of loggerhead turtles and physical characteristics of the beach at Fethiye, Turkey. Journal of the Marine Biological Association of the United Kingdom, 83: 231-232.
- Usategui-Martín, A.; Liria-Loza, A.; Miller, J.D.; Medina-Suárez, M.; Jiménez-Bordón, S.; Pérez-Mellado, V. and Montero, D. (2019). Effects of incubation temperature on hatchling performance and phenotype in loggerhead sea turtle *Caretta caretta*. Endangered Species Research ,38: 45-53.
- Witherington, B.E. (2003). Biological Conservation of Loggerheads: Challenges and opportunities. Loggerhead Sea Turtles. Smithsonian Books, Washington. pp. 295–311.
- Yalçın-Özdilek, Ş.; Özdilek, H.G. and Ozaner, F.S. (2007). Possible Influence of Beach Sand Characteristics on Green Turtle Nesting Activity on Samandağ Beach, Turkey. Journal of Coastal Research, 23:1379-1390.

ARABIC SUMMARY

تأثير درجة حرارة أماكن التعشيش علي عمليتي حضانة وفقس البيض للسلحفاة البحرية كبيرة الرأس Caretta

الدوشى مهدى¹، أمانى أحمد²، محمود إدريس²، إبريك محمد²، محمد عبدالسميع²، علاء معيوف²، الساعدى إمجاور² و رشاد سعيد¹ ¹قسم علم الحيوان، كلية العلوم ، جامعة الأز هر فرع أسيوط ٢٥٢٤ أسيوط ، مصر ⁷قسم الموار د البحرية، كلية الموار د و علوم البيئة، جامعة طبر ق، ليبيا

طبقاً للدراسات السابقة فإن الأبحاث التي تناولت تأثير درجة حرارة أماكن التعشيش (رمال العش) ونجاح عملية الفقس في السلاحف البحرية كبيرة الرأس Caretta caretta علي شواطئ البحر المتوسط بليبيا لا تزال قليلة أو ربما منعدمة خاصةً في الجزء الشرقي من الساح الليبي . مما لا شك فيه أن التغير في العوامل البيئية له تأثير ملحوظ علي بيض تلك الكاتنات؛ خاصةً بفترة الحضانة و عملية الفقس. من ناحية أخري فإن التغير في درجة الحرارة قد لاقي إهتماماً عالمياً في الأونة الأخيرة باعتبارها واحداً من أهم العوامل البيئية التى تؤثر بالسلب او الإيجاب على ملحوظ علي بيض تلك الكاتنات؛ خاصةً بفترة الحضانة و عملية الفقس. من ناحية أخري فإن التغير في درجة الحرارة قد لاقي إهتماماً عالمياً في الأونة الأخيرة باعتبارها واحداً من أهم العوامل البيئية التى تؤثر بالسلب او الإيجاب على الكثير من العمليات الحيوية للكائن الحى. تناولت هذه الدراسة قياس درجة الحرارة بالبيئة المحيطة لوضع البيض (الهواء – البحر – أماكن التعشيش) للسلحفاة كبيرة الرأس Caretta caretta caretta لمع من سلمين يوثير بالسلب او الإيجاب على الكثير من العمليات الحيوية للكائن الحى. تناولت هذه الدراسة قياس درجة الحرارة بالبيئة المحيطة لوضع البيض (الهواء – البحر – أماكن التعشيش) للسلحفاة كبيرة الرأس Caretta caretta caretta مع من من عربي أن من العوب البينية المحيلة لوضع البيض (الهواء – البحر – أماكن التعشيش) للسلحفاة كبيرة الرأس عمر والرطوبة في أماكن التعشيش لربطها مع نجاح (الهواء – البحر – أماكن التعشيش) للسلحفاة كبيرة الرأس Caretta caretta caretta والرطوبة في أماكن التعشيش لربطها مع نجاح المورارة علي عملية إنتاج الصغار من عدمه. أوضحت الدراسة الحالية مدي تأثير التغير في تلك العوامل البيئية خاصة درجة معلية إنتاج الصغار من عدمه. أوضحت الدراسة الحالية مدي تأثير التغير في تلكن التوامل البيئية في أماكن التعشيش المورانة وأماكن التون متغيرة ورارة علي عملية إنتاج الصغار من عدمه. أوضحت الدراسة (سلحالية مدي تأثير التغير في تلك العوامل البيئية خاصة درجة الحرارة علي عملية إنتاج الصغار من عدمه. أوضحت الدراسة (سلحالية مدي تأثير التغير في مالفرائس) بمنطقة طبرق ، ليبيا طبقا معادرارة علي عملية النحاري وأمالي وأمال وأمالي ورماة مورما في من مالعت ماليئي مالمنوي ورارة مالوم ورما مومما في مالي مالمما ورارة عمي مرم ما مدم