A STUDY ON VEGETATION DIVERSITY ALONG CAIRO – ISMAILIA DESERT ROAD, EGYPT

(Received: 14.1.2018)

By S. A. Azer

Flora and Phytotaxonomy Researches Department, Horticultural Research Institute, Agricultural Research Center, Giza, Egypt

ABSTRACT

The aim of this research was to study vegetation diversity among the following habitats: field crops, orchards, gardens, roadsides, wastelands, salt marshes and deserts along Cairo – Ismailia desert road, Egypt. A total of 112 genera and 132 species belonging to 27 dicotyledons, 5 monocotyledons and 1 chlamydospermae families were recorded and identified with regional floras and available checklists. The common polytypic families were Poaceae 25 species followed by Compositae (21 species), then each of Brassicaceae and Chenopodiaceae was represented by 10 species. 15 families were monotypic. Grasses, subshrubs and sedges were represented by 21%, 3% and 2%, respectively at polytypic families only. Annuals taxa presented the highest contributions (65%) at polytypic families. while, biennials represented only 4% in monotypic families. The cluster analysis divided the studied habitats into five groups. Groups 1, 2 and 5 included the same habitats at monotypic and polytypic families, while, groups 2 and 3 contained different habitats in monotypic and polytypic and 60.7% in polytypic families. On the other hand, there was no degree of similarity ratios between species of salt marshes and the following habitats: field crops, orchards and gardens at monotypic families.

Key words: Vegetation, habit, life span, similarity, Cairo-Ismailia desert road.

1. INTRODUCTION

Desert vegetation is a characteristic feature in the inland part of the Eastern Desert where the ground water is shallow (Zahran and Willis, 2009 and Zahran and El-Amier, 2014). The Eastern Desert of Egypt occupies the area extending from the Nile Valley eastward to the Gulf of Suez and the Red Sea, which is about $223,000 \text{ km}^2$, about (22.3%) of the total area of Egypt. It is representing by numerous depression wadis running to the Red Sea or the Nile Valley. It consists of high rugged mountains that run parallel to a short distance from the coast (Salama et al., 2013). In the Eastern Desert, the natural vegetation occurs in the main stream of the wadis as well as on the slopes of the mountains that receive rainfall with mean annual up to 60 mm (Zahran and Willis, 2009 and Zahran and El-Amier, 2014). The plant life in the Eastern desert was studied botanically by different researchers (Kassas, 1953a, 1953b, 1954; Kassas and El-Abyad, 1962; Kassas and Girgis, 1964, 1965; Salama and Fayed, 1989,

1990; Salama and El-Naggar, 1991; Abd El-Ghani, 1998; Boulos, 2008 and Salama, *et al.*, 2013). Most of the previous studies dealt with the different ecological aspects, with less attention to the floristic features of this desert. The Cairo – Ismailia desert road is located in the northern part of the Eastern desert and extends from Cairo till Ismailia cities (about 128km long). The aim of this study was to provide a description of the vegetation diversity among the studied habitats: field crops, orchards, gardens, roadsides, wastelands, salt marshes and deserts along Cairo – Ismailia desert road.

2. MATERIALS AND METHODS

The study area extended from Cairo till Ismailia cities, about 128km long, and located between $(30^{\circ} 05' 04'' \text{ N} - 30 35^{\circ} 09'' \text{ N} \text{ and } 31^{\circ} 14' 30'' \text{ E} - 32^{\circ} 15' 49'' \text{ E})$ (Fig. 1). Several visits were performed along Cairo–Ismailia desert road from March 2016 till March 2017. Field data were gathered from the following habitats: field crops, orchards, gardens, roadsides, wastelands,

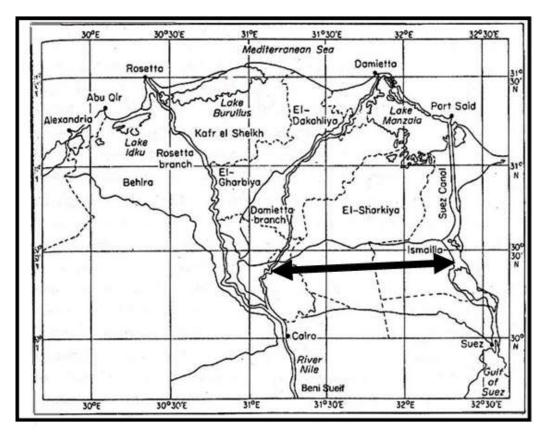


Fig. (1): A map of the location of Cairo – Ismailia desert road, Egypt.

salt marshes and deserts. The collected species were recorded to represent the vegetation diversity among the studied habitats. The recorded species were arranged alphabetically with their families and genera. Voucher specimens were collected and identified at the herbarium of Flora and Phytotaxonomy Research Department (CAIM), Horticultural Research Institute, Agricultural Research Center, Giza, Egypt and arranged alphabetically with their families. Species identification was done according to Täckholm (1974); El-Hadidi, and Fayed (1994/95); Boulos (1995, 1999, 2000, 2002, 2005, 2009) and updated by Angiosperm Phylogeny Group III (2009); Chase and Reveal (2009) and Haston et al., (2009). Numerical analysis of the studied habitats was carried out and based on hierarchical cluster analysis. The retrieved output was used to construct specific ecological relationships among the studied habitats. The data were treated as a binary character using SPSS version 22 (SPSS, 2013). The output was plotted in the form of dendrogram. The dendrogram was based on average linkage (between groups) and rescaled distance cluster combine.

3. RESULTS AND DISCUSSION

3.1. Floristic composition of monotypic and polytypic families

The lists of species were arranged alphabetically with their monotypic and polytypic families and genera. The presence or absence values among the studied habitats are listed in (Tables 1 & 2). The current study recorded the presence of 132 species, representing 112 genera (Table 3). The most distributed polytypic families were Poaceae and Compositae. Poaceae was represented by 25 species (18.94%) and Compositae by 21 species (15.91%). In addition, both of Brassicaceae and Chenopodiaceae were 10 species (7.58%). In addition, the following families: Zygophyllaceae and Euphorbiaceae were represented by 5 species (3.79%). Moreover, 4 species were recorded from each of Aizoaceae. Amaranthaceae, Convolvulaceae and Solanaceae and 3 species from each of Apiaceae, Malvaceae and Polygonaceae. On the other hand, 15 families were monotypic. The four major distributed families (Poaceae, Compositae, Chenopodiaceae) Brassicaceae and were reported earlier by Mashaly et al. (2009); Hamed et al. (2012); Azer (2013) and Amer et al. (2015)

		Veg	etation t	raits	Studied habitats						
No.	Families and taxa	Division	Habit	Life span	Field crops	Orchards	Gardens	Roadsides	Wastelands	Deserts	Salt marshes
	Arecaceae	Μ									
1	Phoenix dactylifera L.		tree	Р	1	1	1	1	1	1	0
	Boraginaceae	D									
2	Heliotropium arbainense Fresen.		herb	Р	0	1	0	0	0	1	0
	Cleomaceae	D									
3	Cleome droserifolia (Forssk.) Delile		herb	Р	0	0	0	0	0	1	0
	Cucurbitaceae	D									
4	Citrullus colocynthis (L.) Schrad.		herb	Р	0	0	0	0	0	1	0
	Ephedraceae	С									
5	Ephedra alata Decne.		shrub	Р	0	0	0	0	0	1	0
	Geraniaceae	D									
6	Erodium laciniatum (Cav.) Willd.		herb	Α	0	0	0	0	0	1	0
	Juncaceae	Μ									
7	Juncus bufonius L.		rush	Α	0	0	0	0	0	0	1
	Neuradaceae	D									
8	Neurada procumbens L.		herb	Α	0	0	0	0	0	1	0
	Oxalidaceae	D									
9	Oxalis corniculata L.		herb	Р	1	1	0	0	0	0	0
	Portulacaceae	D									
10	Portulaca oleracea L.		herb	А	1	1	1	1	0	0	0
	Primulaceae	D									
11	Anagallis arvensis L.		herb	Α	1	1	1	0	0	0	0
	Resedaceae	D									
12	Ochradenus baccatus Delile		shrub	Р	0	0	0	0	0	1	0
	Tamaricaceae	D									
13	Tamarix senegalensis DC.		shrub	Р	0	0	0	1	1	1	1
	Typhaceae	Μ									
14	Typha domingensis Pers.		herb	Р	0	0	0	0	0	0	1
	Urticaceae	D									
15	Urtica urens L.		herb	Α	1	1	0	0	0	0	0

 Table (1): List of monotypic families and data matrix of 15 species distributed among the studied habitats along Cairo-Ismailia desert road.

Division: (C= Chlamydospermae, D= Dicotyledons, M= Monocotyledons). Life span: (A= Annuals, P= Perennials). Data matrix: (1= presence, 0 = absence).

as the most frequent families in the studied areas. Similar conclusion has been reached by Shaheen (2002) and Abd El-Ghani and Fawzy (2006).

3.2. Degree of similarity between monotypic and polytypic families

The data presented in (Table 4), showed that field crops and orchard habitats showed the highest degree of similarity ratio 83.3% followed by 66.7% between roadsides and wastelands habitats, while the least ratio 7.7% was recorded between field crops and deserts habitat at the monotypic families. On the other hand, there was no degree of similarity value between salt marshes habitat and the following ones: field crops, orchards and gardens. Regarding, the polytypic families (Table 5) the highest degree of similarity ratio 60.7% was recorded between field crops and orchards habitats, followed by 46.9% between gardens and roadsides habitats.

	along Cairo-Ismailia desert road.	Veg	etation trai	ts	s Studied habitats						
No.	Families and taxa							•			
110.			Habit	Life span	Field crops	Orchards	Gardens	Roadsides	Wastelands	Deserts	Salt marshes
	Aizoaceae	D									
1	Aizoon canariense L.		herb	Α	0	0	0	1	0	1	0
2	Mesembryanthemum crystallinum L.		herb	А	0	0	0	1	0	1	0
3	Mesembryanthemum forskahlii Hochst. ex Boiss.		herb	Α	0	0	0	1	0	1	0
4	Trianthema portulacastrum L.		herb	Α	0	0	1	1	1	0	0
	Amaranthaceae	D									
5	Aerva javanica (Burm.f.) Juss. ex Schult.		subshrub	Р	0	0	0	0	0	1	0
6	Amaranthus blitum subsp. oleraceus (L.) Costea		herb	Α	1	1	1	1	0	0	0
7	Amaranthus hybridus L.		herb	Α	1	0	1	0	0	0	0
8	Amaranthus viridis L.		herb	Α	1	0	1	0	0	0	0
	Apiaceae	D									
9	Ammi majus L.		herb	Α	1	0	1	0	0	0	0
10	Ammi visnaga (L.) Lam.		herb	Α	1	0	1	0	0	0	0
11	Deverra tortuosa (Desf.) DC.		herb	Р	0	0	0	0	0	1	0
	Apocynaceae	D									
12	Calotropis procera (Aiton) Dryand.		shrub	Р	0	0	0	1	1	1	0
13	Cynanchum acutum L.		herb	Р	0	1	1	1	1	0	0
	Brassicaceae	D									
14	Brassica nigra (L.) K. Kotch		herb	Α	1	1	0	1	0	0	0
15	Brassica tournefortii Gouan		herb	Α	1	1	0	1	0	0	0
16	Capsella bursa-pastoris (L.) Medik.		herb	Α	1	1	0	0	0	0	0
17	Eruca vesicaria (L.) Cav.		herb	Α	1	1	1	1	0	0	0
18	Farsetia aegyptia Turra.		herb	Р	0	0	0	0	0	1	0
19	Matthiola longipetala (Vent.) DC.		herb	А	0	0	0	1	0	1	0
20	Raphanus raphanistrum L.		herb	А	1	1	0	0	0	0	0
21	Sinapis alba L.		herb	А	0	0	1	1	0	0	0
22	Sisymbrium irio L.		herb	Α	1	1	1	1	0	0	0
23	Zilla spinosa (L.) Prantl		shrub	Р	0	1	0	0	0	1	0
	Caryophyllaceae	D									
24	Gypsophila capillaris (Forssk.) C. Chr.		herb	Р	0	0	0	0	0	1	0
25	Herniaria hirsuta L.		herb	Α	0	0	0	0	0	1	0
	Chenopodiaceae	D									
26	Anabasis articulata (Forssk.) Moq.		shrub	S	0	0	0	0	0	1	0
27	Anabasis setifera Moq.		subshrub	S	0	0	0	0	0	1	0
28	Atriplex prostrata subsp. calotheca (Rafn) M.A.Gust.		herb	А	0	1	0	0	0	1	1
29	Bassia indica (Wight) A.J.Scott		herb	А	0	0	1	1	1	1	0
30	Bassia muricata (L.) Asch.		herb	А	0	1	0	0	1	1	0
31	Beta vulgaris L.		herb	А	1	1	0	0	0	0	0
32	Chenopodium album L.		herb	А	1	1	1	1	1	0	0
33	Chenopodium murale L.		herb	А	1	1	1	1	1	0	0
34	Chenopodium ambrosioides (L.) Mosyakin &		herb	В	1	1	1	1	0	0	0
	Clemants										
35	Haloxylon salicornicum (Moq.) Bunge ex Boiss.		herb	Р	0	0	0	0	0	1	0
	Compositae	D									
36	Achillea fragrantissima (Forssk.) Sch. Bip.		herb	Р	0	0	0	0	0	1	0

Table (2): List of polytypic families and data matrix of 117 species distributed among the studied habitats along Cairo-Ismailia desert road.

Table (2): Continued I

	e (2): Continued I	etation trai	ts	Studied habitats							
No.	No. Families and taxa		Habit	Life span	Field crops	Orchards	Gardens	Roadsides	Wastelands	Deserts	Salt marshes
37	Artemisia monosperma Delile		subshrub	Р	0	0	0	0	0	1	0
38	Bidens pilosa L.		herb	Α	0	1	1	0	0	0	0
39	Brocchia cinerea (Delile) Vis.		herb	Α							
40	Centaurea aegyptiaca L.		herb	В	0	0	0	0	0	1	0
41	<i>Cichorium endivia</i> L. subsp. <i>divaricatum</i> (Schousb.) P.D. Sell		herb	А	1	0	0	0	1	0	0
42	Echinops spinosissimus Turra		herb	Р	0	0	0	0	0	1	0
43	Eclipta prostrata (L.) L.		herb	Α	1	0	0	0	0	0	0
44	Erigeron bonariensis L.		herb	А	1	1	0	0	0	0	0
45	Iphiona mucronata (Forssk.) Asch. & Schweinf.		herb	Р	0	0	0	0	0	1	0
46	Lactuca serriola L.		herb	В	0	0	0	0	0	1	0
47	Laphangium luteoalbum (L.) Tzvelev	<u> </u>	herb	А	0	0	1	1	1	0	0
48	Launaea mucronata (Forssk.) Muschl.		herb	В	0	0	0	0	0	1	0
49	Launaea nudicaulis (L.) Hook.f.		herb	Р	0	1	1	1	0	1	0
50	Matricaria chamomilla L.		herb	А	0	0	1	1	0	0	0
51	Pluchea dioscoridis (L.) DC.		herb	Р	0	0	0	0	1	1	1
52	Pulicaria undulata (L.) C.A.Mey.		herb	Р	0	0	0	0	0	1	0
53	Reichardia tingitana (L.) Roth		herb	А	0	1	0	0	1	1	0
54	Senecio desfontainei Druce		herb	А	0	1	1	1	0	1	0
55	Sericocarpus linifolius (L.) "Britton, Sterns & Poggenb.		herb	А	0	0	1	0	1	0	0
56	Sonchus oleraceus (L.) L.		herb	Α	1	1	1	1	1	0	0
	Convolvulaceae										
57	Convolvulus arvensis L.	D	herb	Р	1	1	1	1	1	0	0
58	Convolvulus lanatus Vahl		herb	Р	0	0	0	0	0	1	0
59	Ipomoea cairica (L.) Sweet		herb	Р	0	0	0	0	1	0	0
60	Ipomoea carnea Jacq.		shrub	Р	0	0	0	0	1	0	0
	Cyperaceae	Μ									
61	Cyperus articulatus L.		sedge	Р	0	0	0	0	0	0	1
62	Cyperus rotundus L.		sedge	Р	1	1	1	1	1	0	0
	Euphorbiaceae	D					_		_		
63	Chrozophora tinctoria (L.) A.Juss.		herb	A	0	0	0	0	0	1	0
64	Euphorbia heterophylla L.		herb	A	0	0	1	1	1	0	0
65	Euphorbia peplus L.		herb	A	1	1	1	1	0	0	0
66	Euphorbia retusa Forssk.		herb	A	0	0	0	0	0	1	0
67	Ricinus communis L.	D	shrub	S	1	1	0	0	1	0	0
69	Leguminosae	D	le e vile	Р	0	1	0	1	1	0	
68 69	Alhagi graecorum Boiss. Leucaena leucocephala (Lam.) De Wit		herb	P T	0	1 0	0	1 0	1	0	0
69 70	Lotus glaber Mill.		tree herb	A	0	0	0	1	0	0	0
70	<i>Lotus glaber</i> Mill. <i>Medicago polymorpha</i> L.		herb	A A	1	1	1	1 0	0	0	0
71	Medicago polymorpha L. Melilotus indicus (L.) All.		herb	A	1	1	1	0	0	0	0
72	Sesbania sesban (L.) Merr.		shrub	A S	1	1	0	0	1	0	0
73	Trifolium alexandrinum L.		herb	A	1	1	1	0	1	0	0
74	Trifolium alexandrinum L.	<u> </u>	herb	A	1	1	0	0	1	0	0
15	Malvaceae	D	nero	17				0	1		
76	Corchorus olitorius L.		herb	Α	1	1	0	0	1	0	0
70	Malva parviflora L.	<u> </u>	herb	A	1	1	1	1	1	1	0

Table (2): Continued II

	e (2): Continued II	Vegetation traits Studied habitats									
No.	Families and Taxa	Division	Habit	Life span	Field crops	Orchards	Gardens	Roadsides	Wastelands	Deserts	Salt marshes
78	Sida spinosa L.		herb	Р	0	0	0	0	1	0	0
	Plantaginaceae	D									
79	Plantago ovata Forssk.		herb	Α	0	1	1	0	0	1	0
80	Plantago major L.		herb	Α	1	1	1	1	0	0	0
	Poaceae	Μ									
81	Aristida mutabilis Trin. & Rupr.		grass	Α	0	0	0	0	0	1	0
82	Avena fatua L.		grass	Α	1	0	1	0	0	0	0
83	Avena sativa L.		grass	Α	1	0	1	0	0	0	0
84	Cenchrus biflorus Roxb.		grass	Α	0	1	1	1	0	0	0
85	Cynodon dactylon (L.) Pers.		grass	Р	1	1	1	1	1	1	1
86	Desmostachya bipinnata (L.) Stapf.		grass	Α	0	1	0	0	1	0	0
87	Digitaria sanguinalis (L.) Scop.		grass	Α	0	1	1	0	0	0	0
88	Echinochloa colona (L.) Link.		grass	Α	1	1	0	1	0	0	0
89	Echinochloa stagnina (Retz.) P. Beauv.		grass	Α	1	0	0	1	0	0	0
90	Hordeum murinum L. subsp. leporinum (Link) Arcang.		grass	А	0	0	1	1	0	1	0
91	Imperata cylindrica (L.) Raeusch.		grass	Р	0	0	0	0	1	0	1
92	Lolium multiflorum Lam.		grass	А	1	1	1	1	0	0	0
93	Panicum coloratum L.		grass	А	1	1	1	0	0	0	0
94	Panicum turgidum Forssk.		grass	Р	0	0	0	0	0	1	0
95	Pennisetum divisum (Forssk. ex J.F.Gmel.) Henrard		grass	Р	0	0	0	0	0	1	0
96	Phalaris minor Retz.		grass	Α	1	1	1	1	0	0	0
97	Phragmites australis (Cav.) Trin. ex Steud.		grass	Р	0	1	0	0	1	0	1
98	Poa annua L.		grass	Α	1	1	1	0	0	0	0
99	Polypogon monspeliensis (L.) Desf.		grass	Α	1	1	0	0	1	0	0
100	Schismus barbatus (L.) Thell.		grass	Α	0	0	0	0	0	1	0
101	Setaria verticillata (L.) P.Beauv.		grass	Α	1	1	1	1	0	0	0
102	Setaria viridis (L.) P.Beauv.		grass	Α	1	1	1	1	0	0	0
103	Stipa capensis Thunb.		grass	Α	0	0	0	0	0	1	0
104	Triticum aestivum L.		grass	Α	0	0	0	1	0	0	0
105	Triticum durum Desf.		grass	А	0	0	0	1	0	0	0
	Polygonaceae	D	<u> </u>								
106	Polygonum aviculare L.		herb	Α	0	0	1	1	1	0	1
107	Rumex dentatus L.		herb	Α	1	1	1	0	1	0	0
108	Rumex vesicarius L.		herb	Α	0	0	0	0	0	1	0
	Solanaceae	D			l				1		
109	Hyoscyamus muticus L.	<u> </u>	herb	Р	0	0	0	1	0	1	0
110	Lycopersicon esculentum Mill.		herb	А	1	0	0	1	0	0	0
111	Solanum americanum Mill.	[herb	А	1	1	0	0	1	0	0
112	Withania somnifera (L.) Dunal		herb	Р	0	0	0	0	1	0	0
	Zygophyllaceae	D									
113	Fagonia mollis Delile		herb	Р	0	0	0	0	0	1	0
114	Tribulus terrestris L.		herb	А	0	0	0	1	1	1	0
115	Zygophyllum album L.f.		shrub	Р	0	0	0	0	1	1	0
116	Zygophyllum coccineum L.	[shrub	Р	0	0	0	0	1	1	0
117	Zygophyllum simplex L.	[herb	В	0	0	0	1	1	1	0
	ion: (D- Dicotyledons M- Monocotyledons) Life				•					<u> </u>	Data

Division: (D= Dicotyledons, M= Monocotyledons). Life span: (A= Annuals, B= Biennials, P= Perennials). Data matrix: (1= presence, 0 = absence).

No.	recorded along Cairo – J	No. of Genera	No. of Species	Ratio of Species
	MONOTYPIC FAMILIES			
1	Arecaceae	1	1	0.76
2	Boraginaceae	1	1	0.76
3	Cleomaceae	1	1	0.76
4	Cucurbitaceae	1	1	0.76
5	Ephedraceae	1	1	0.76
6	Geraniaceae	1	1	0.76
7	Juncaceae	1	1	0.76
8	Neuradaceae	1	1	0.76
9	Oxalidaceae	1	1	0.76
10	Portulacaceae	1	1	0.76
11	Primulaceae	1	1	0.76
12	Resedaceae	1	1	0.76
13	Tamaricaceae	1	1	0.76
14	Typhaceae	1	1	0.76
15	Urticaeae	1	1	0.76
	POLYTYPIC FAMILIES			
16	Poaceae	21	25	18.94
17	Compositae	20	21	15.91
18	Brassicaceae	9	10	7.58
19	Chenopodiaceae	7	10	7.58
20	Leguminosae	7	8	6.06
21	Zygophyllaceae	4	5	3.79
22	Euphorbiaceae	4	5	3.79
23	Aizoaceae	4	4	3.03
24	Amaranthaceae	3	4	3.03
25	Convolvulaceae	2	4	3.03
26	Solanaceae	4	4	3.03
27	Apiaceae	2	3	2.27
28	Malvaceae	3	3	2.27
29	Polygonaceae	2	3	2.27
30	Apocynaceae	2	2	1.52
31	Caryophyllaceae	2	2	1.52
32	Cyperaceae	1	2	1.52
33	Plantaginaceae	1	2	1.52
	Total	112	132	100

 Table (3): List of monotypic and polytypic families with their species numbers and ratios recorded along Cairo – Ismailia desert road.

	mong the ste	allea maore	ato arong (
	Proximity Matrix									
Matrix File Input										
Habitats	Field crops	Orchards	Gardens	Roadsides	Wastelands	Deserts	Salt marshes			
Field crops	1.000									
Orchards	0.833	1.000								
Gardens	0.600	0.500	1.000							
Roadsides	0.333	0.286	0.500	1.000						
Wastelands	0.167	0.143	0.250	0.667	1.000					
Deserts	0.077	0.154	0.091	0.200	0.222	1.000				
Salt marshes	0.000	0.000	<u>0.000</u>	0.200	0.250	0.091	1.000			

 Table (4): Proximity matrix showed similarity value of monotypic families recorded among the studied habitats along Cairo - Ismailia desert road.

Table (5): Proximity matrix showed similarity value of polytypic families recorded among the
studied habitats along Cairo - Ismailia desert road.

	Proximity Matrix										
		Matrix File Input									
Habitats	Field crops	Orchards	Gardens	Roadsides	Wastelands	Deserts	Salt marshes				
Field crops	1.000										
Orchards	0.607	1.000									
Gardens	0.469	0.463	1.000								
Roadsides	0.324	0.361	0.469	1.000							
Wastelands	0.225	0.300	0.243	0.243	1.000						
Deserts	0.022	0.100	0.080	0.173	0.143	1.000					
Salt marshes	<u>0.019</u>	0.055	0.038	0.038	0.119	0.058	1.000				

On the other hand, the lowest ratio (1.9%) was recorded between field crops and salt marshes habitats. On the whole, the same degree of similarity ratio 24.3% was noticed between (gardens and wastelands) and (roadsides and wastelands).

3.3. Cluster analysis of monotypic and polytypic families

Based on measured values, the cluster analysis of monotypic and polytypic families classified the studied habitats into five groups namely (G1, G2, G3, G4 and G5). The dendrograms (Figs. 2 & 3) and (Table 6) of monotypic and polytypic families contained the same habitats at the following groups: G1, G4 and G5. Group 1 included field crops and orchards. Group 4 contained desert habitat and group 5 included salt marshes habitat. On the other hand, groups 2 and 3 contained different habitats at monotypic and polytypic families. Group 2 contained gardens habitat at monotypic families, while; it contained gardens and roadsides habitats at polytypic ones. In addition, group 3 included roadsides and wastelands habitat in monotypic families, while, it contained wastelands at polytypic ones.

3.4. Habit ratios of monotypic and polytypic families

The spectrum of habit ratios (Fig. 4), showed that herb species had the highest contributions 66% in monotypic followed by 62% at polytypic families. Shrubs and trees were recorded at monotypic and polytypic families. They

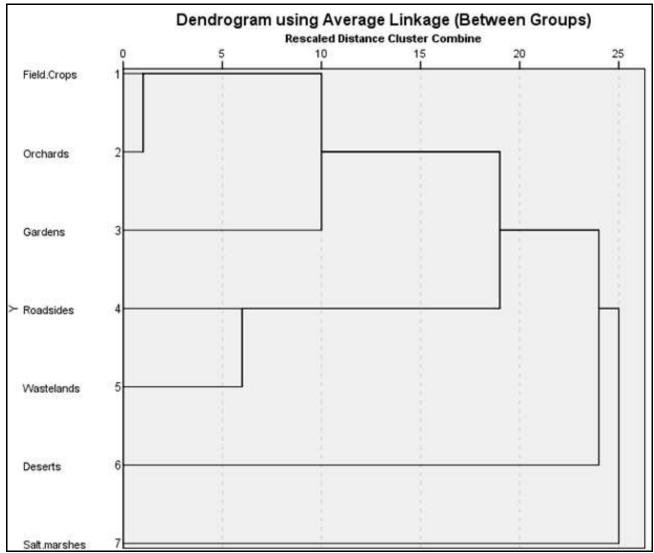


Fig. (2): Dendrogram showed similarity value of monotypic families recorded among the studied habitats along Cairo-Ismailia desert road.

represented by 20% and 7% at monotypic families; while there were 11% and 1% in polytypic. Rushes (Juncus bufonius L.) were recorded in monotypic families and represented by 7%. On the other hand, grasses, subshrubs and trees were recorded in polytypic families only. They represented by 21%, 3% and 2%, respectively. The low number of shrubs and trees in the current study related to the high intensity of disturbance due to agricultural activities along Cairo-Ismailia desert road; this fact was also reported by Kim et al. (2002), Abd El-Ghani et al. (2013) and Amer et al. (2015). This indicated that the floristic structure of the studied area was affected by human impact (Shaltout and El-Fahar, 1991; Abd El-Ghani et al., 2011 and Amer et al., 2015).

3.5. Life span ratios of monotypic and polytypic families

The spectrums of life span ratios of the studied habitats (Fig. 4) revealed that the perennial species of monotypic families dominated the vegetation diversity among the studied habitats. They represented 53%, followed by annual herbs 47%. On the other hand, the annual species of monotypic families dominated the vegetation among the studied habitats. They represented 65%, followed by perennials 31%. Moreover, biennual species of polytypic families represented 4% and not recorded at the monotypic ones (Fig.4). Shaltout and Sharaf El-Din (1988) reported that the flourishing of annuals species at different habitats is related to their great plasticity under

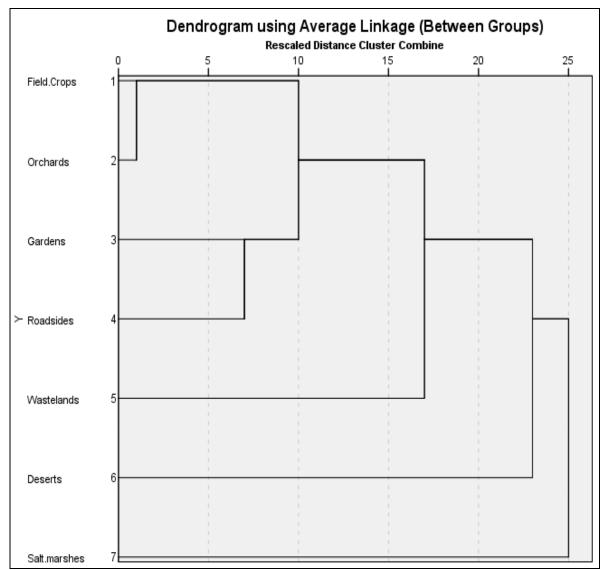


Fig. (3): Dendrogram showed similarity value of polytypic families recorded among the studied habitats along Cairo - Ismailia desert road.

Table (6): Grouping of monotypic and polytypic families among the studied hal	bitats along
Cairo- Ismailia desert road.	

Group numbers	Monotypic families	Polytypic families
G1	Field crops and Orchards	Field crops and Orchards
G2	(Gardens)	(Gardens and Roadsides)
G3	(Roadsides and wastelands)	(Wastelands)
G4	Deserts	Deserts
G5	Salt marshes	Salt marshes

different situations. Abd El-Ghani *et al.* (2013) reported the short life span ratios of annual species lead to the frequent occurrence during the favorable seasons which supports the present investigation. These explanations are supported by the present investigation based on the recorded species among different habitats.

3.6. Angiospermae and Gymnospermae ratios of monotypic and polytypic families

The study recorded the presence of 33 families included 15 monotypic and 18 polytypic families. The monotypic families were 11 dicotyledons (73%), 3 monocotyledons (20%) and 1 chlamydospermae (7%) families. The

polytypic families contained 15 dicotyledons (83%) and 3 monocotyledons (17%) families (Fig. 4). Angiospermae (dicotyledons and monocotyledons families) constituted the highest ratios of distribution at monotypic and polytypic families. On the other hand, Gymnospermae included chlamydospermae (*Ephedra alata* Decne.) was recorded only at monotypic families (Fig. 4).

3.7. Habitat ratios of monotypic and polytypic families

It was obvious that the monotypic and polytypic families constituted the main bulk of

the recorded species at salt marshes and roadside habitats; respectively. The highest ratio 83% of monotypic families were recorded at salt marshes followed by 67% at deserts then 61% at filed crop habitats; while the least one 44% was recorded at filed crops habitat. Regarding the polytypic ones, the highest ratio 56% was noticed at roadsides followed by 53% at both gardens and wastelands habitat, while the least one (17%) was noticed in salt marshes (Fig. 5). Similar conclusion was reached by Fawzi, *et al.* (2017).

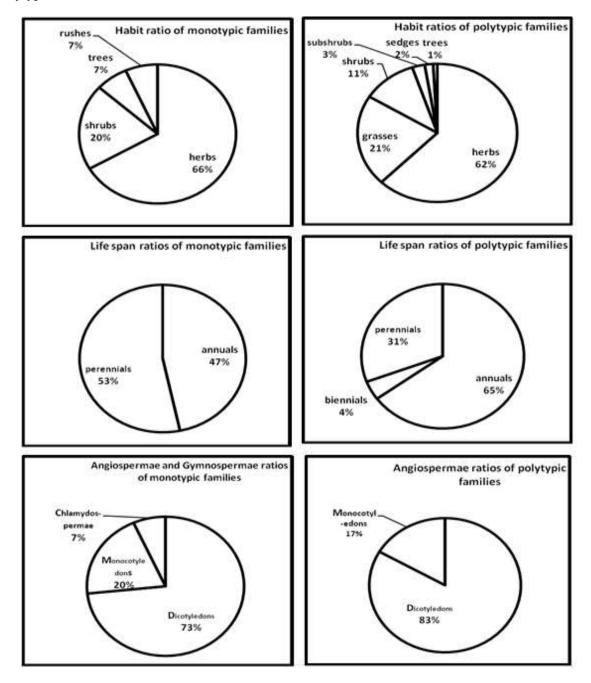


Fig. (4): Spectrum showed ratios of habit, life span and Angiospermae and Gymnospermae of monotypic and polytypic families studied along Cairo-Ismailia desert road.

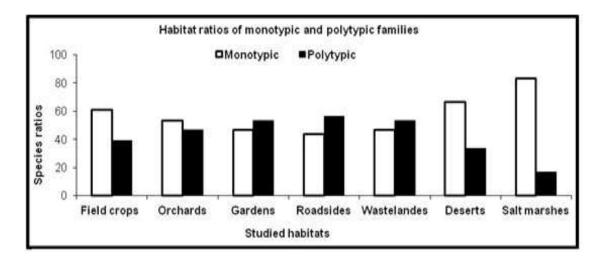


Fig. (5): Histogram showed the habitat ratios of monotypic and polytypic families along Cairo-Ismailia desert road.

Conclusions

In this study, the analysis of vegetation diversity concluded that the largest distributed polytypic families were Poaceae followed by Compositae then Chenopodiaceae and Brassicaceae. In addition 15 families were monotypic. Herbs dominated at monotypic and polytypic families. The dominant life span species were annuals at polytypic habitats followed by perennial species at monotypic ones. The cluster analysis of monotypic and polytypic families divided the studied habitats into five groups. Moreover, field crops and orchard habitats showed the highest degree of similarity ratios at both monotypic and polytypic families. On the other hand, there was no similarity between species of salt marshes habitat and species of field crops, orchards and gardens.

4. REFERENCES

- Abd El-Ghani M. M. (1998). Environmental correlates of species distribution in arid desert ecosystems of eastern Egypt. J. Arid Environ., 38 (2): 297–313.
- Abd El-Ghani M. M. and Fawzy A. M. (2006). Plant diversity around springs and wells in five oases of the Western Desert, Egypt. Int'l., J. Agric. Biol., 8 (2): 249-255.
- Abd El-Ghani M. M., Bornkamm R., El-Sawaf N. and Turkey H. (2011). Plant species distribution and spatial habitat heterogeneity in the landscape of urbanizing desert ecosystem of Egypt. Urban Ecosyst., 14 (4): 585-616.

- Abd El-Ghani M. M., Soliman A. T., Hamdy R. and Bennoba E. (2013). Weed flora in the reclaimed lands along the northern sector of the Nile Valley in Egypt. Turk. J. Bot., 37 (3): 464-488.
- Amer W., Soliman A. and Hassan W. (2015). Floristic composition of Nile islands in Middle Egypt with special reference to the species migration route. J. Amer. Sci., 11 (6): 14-23.
- Angiosperm Phylogeny Group III. (2009). an update of the Angiosperm Phylogeny Group classification for the orders and families of flowering plants: APG III". Bot. J. the Linn Soc., 161 (2): 105–121.
- Azer S. A. (2013). Study on the plant diversity in Saqqara region, Giza, Egypt. Egypt J. Biotech., 45 (2): 1-17.
- Boulos L. (1995). Flora of Egypt Checklist. Al Hadara Publishing, Cairo, Egypt. pp.1-283.
- Boulos L. (1999). Flora of Egypt. vol. 1 (Azollaceae–Oxalidaceae). Al-Hadara Publishing, Cairo, Egypt. pp.1-419.
- Boulos L. (2000). Flora of Egypt. vol. 2 (Geraniaceae–Boraginaceae). Al-Hadara Publishing, Cairo, Egypt. pp.1-352.
- Boulos L. (2002). Flora of Egypt. vol. 3 (Verbinaceae – Compositae). Al-Hadara Publishing, Cairo, Egypt. pp.1-373.
- Boulos L. (2005). Flora of Egypt. vol. 4 (Monocotyledons: Alismataceae – Orchidaceae). Al Hadara Publishing, Cairo, Egypt. pp.1-617.
- Boulos L. (2008). Flora and vegetation of the deserts of Egypt. Flora Mediter.

18: 341- 359.

- Boulos L. (2009). Flora of Egypt checklist (Revised annotated edition). Al Hadara Publishing Cairo Egypt. pp.1-410.
- Chase M. W. and Reveal J. L. (2009). A phylogenetic classification of the land plants to accompany APG III". Bot. J. Linn. Soc., 161 (2): 122–127.
- El-Hadidi N. and Fayed A. (1994/95). Materials for excursion flora of Egypt. Cairo University Herbarium. Täeckholmia, 15, pp.1-233.
- Fawzi N. M., Abdelmaksoud H. S. and Azer S. A. (2017). Floristic composition of Dahab Island, at Nile region, Egypt. Curr. Sci. Int'l., 6 (4); 729-745.
- Hamed S. T., Sheded M. G. and Owis M. (2012). Floristic composition of some riverian islands at Qena governorate–Egypt. 2nd International conference at Minia University, Egypt J. Bot., pp. 299-322.
- Haston E., Richardson J. E., Stevens P. F., Chase M. W. and Harris D. J. (2009). The Linear Angiosperm Phylogeny Group (LAPG) III: a linear sequence of the families in APG III. Bot. J. Lin Soc., 161 (2): 128–131.
- Kassas M. (1953a). Habitats and plant communities in the Egyptian deserts: I. Introduction. J. Ecol., 40 (2): 342–351.
- Kassas M. (1953b). Habitats and plant communities in the Egyptian deserts: II. The features of a desert community. J.Ecol., 41(2): 248–256.
- Kassas M. (1954). Habitats and plant communities in the Egyptian deserts: III. The wadi bed. J. Ecol., 41(2): 424-441.
- Kassas M. and El-Abyad M. S. (1962). On the Phytosociology of the desert vegetation of Egypt. Ann. of Arid Zone, 1(1): 54– 83.
- Kassas M. and Girgis W. A. (1964). Habitats and plant communities in the Egyptian deserts. The limestone plateau. J. Ecol., 52 (1):107–119.
- Kassas M. and Girgis W. A. (1965). Habitat and plant communities in the Egyptian desert. VI. The units of a desert ecosystem. J. Ecol., 53 (3): 715–728.
- Kim Y. M., Zerbe S. and Kowarik I. (2002). Human impact on flora and habitats in Korean rural settlements. J. Preslia, 74 (4): 409-419.

- Mashaly I. A., El-Habashy I. E., El-Halawany E. F. and Botany G. O. (2009). Habitat and plant communities in the Nile delta of Egypt. II. Irrigation and drainage canal bank habitat. Pak. J. Biol. Sci., 12 (12): 885-895.
- Salama F. M. and Fayed A. A. (1989). Phytosociological studies along the Idfu-Marsa Alam road. Feddes Repert., 100 (3-4): 191–195.
- Salama F. M. and Fayed A. A. (1990). Phytosociological study on the deltaic part and the principal channel of wadi Qena, Egypt. Feddes Repert., 101 (1-2): 89–95.
- Salama F. M. and El-Naggar S. M. (1991). Phytosociology of wadi system west of Qusseir province. Feddes Repert., 102 (5-6): 453–468.
- Salama F., Abd El-Ghani M. and El-Tayeh N. (2013). Vegetation and soil relationships in the inland wadi ecosystem of central Eastern Desert, Egypt. Turk. J. Bot., 37 (3): 489-498.
- Shaheen A. M. (2002). Weed diversity of newly farmed land on the southern border of Egypt (Eastern and Eastern shores of Lake Nasser). Pak. J. Biol. Sci., 5 (4): 602-608.
- Shaltout K. H. and Sharaf El-Din A. (1988). Habitat types and plant communities along a transect in the Nile Delta region. Feddes Repert., 99 (3-4): 153-162.
- Shaltout K. H. and El-Fahar R. (1991). Diversity and phenology of weed communities in the Nile Delta region. J. Veget. Sci., 2 (3): 385-390.
- SPSS (2013). IBM SPSS Statistics for Windows, Version 22.0. Armonk, NY: IBM Corp., USA. pp.1-250.
- Täckholm V. (1974). Students' Flora of Egypt. 2nd ed., Cairo University. Pub by Cooperative Printing Company Beirut. Lebanon pp. 42-790.
- Zahran M. A. and Willis A. J. (2009). The vegetation of Egypt. 2nd ed. Springer Publication. Cairo, Egypt pp.1-427.
- Zahran M. A. and El-Amier Y. A. (2014). Ecology and establishment of fiber producing taxa naturally growing in the Egyptian deserts. Egypt. J. Basic and Appl. Sci., 1(3-4): 144-150.

	S. A. Azer						
--	------------	--	--	--	--	--	--

دراسة على تنوع الكساء الخضرى خلال طريق القاهرة - الاسماعيلية الصحراوى، مصر

صفوت أمين عازر

قسم بحوث الفلورة وتصنيف النباتات – معهد بحوث البساتين – مركز البحوث الزراعية – الجيزة – مصر

ملخص

يهدف هذا البحث الى در اسة التنوع النباتى بين البيئات التالية: المحاصيل الحقلية، البساتين، الحدائق، حواف الطرق، الأراضى المهملة، المستنقعات الملحية والصحراء خلال طريق القاهرة الاسماعيلية الصحراوى. تم تسجيل 112 جنسا و122 نوعاً نباتياً تتبع 27 فصيلة من ذوات الفلقتين، 5 فصائل نباتية من ذوات الفلقة الواحدة وفصيلة واحدة تتبع معراة البذور وقد تم جمع وتعريف هذه الأنواع النباتية بالاستعانة بالمجموعات النباتات الإقليمية والعينات المرجعية المتاحة. سجلت الفصيلة النجيلية عديدة النمط أعلى عدد فى تمثيلها للأنواع النباتية حيث سجلت 25 نوعا نباتيا بينما سجلت الفصيلة المركبة 21 نوعا، ثم 10 انواع لكل من الفصيلة الصليبية والزربيحية. كما كشفت الدراسة عن وجود درجة عالية من والاحراش 2% فى الفصائل عديدة النمط أعلى عدد فى تمثيلها للأنواع النباتية حيث سجلت 25 نوعا نباتيا بينما سجلت الفصيلة إمركبة 21 نوعا، ثم 10 انواع لكل من الفصيلة الصليبية والزربيحية. كما كشفت الدراسة عن وجود درجة عالية من والاحراش 2% فى الفصائل عديدة النمط فعظ مثلت بنوع نباتى واحد. بلغت نسبة الأنواع العشبية %10، الشجيرات والاحراش 2% فى الفصائل عديدة النمط فقط مثلت الحوليات باعلى نسبة %60 فى الفصائل عديدة النمط. بينما مثلت والاحراش 2% فى الفصائل عديدة النمط فقط مثلت الحوليات باعلى نسبة الأنواع العشبية والاه. والاحرام عدين 10 للم 2% فى الفصائل وحيدة النمط فقط أظهرت التحليلات العقودية درجة كبيرة من التشابه بين نبتات البيئات المدروسة، حيث قسمت الأنواع حسب هذه التحليلات إلى خمسة مجموعات. مثلت المروسة فى نبتات البيئات المدروسة، حيث قسمت الأنواع حسب هذه التحليلات إلى خمسة مجموعات البيئات المدروسة فى نبتات البيئات المدروسة، حيث قسمت الأنواع حسب هذه التحليلات إلى خمسة مجموعات البولى، والرابعة، والخامسة بنفس البيئات المدروسة فى الفصائل وحيدة النمط وحيدة النمط وعديد النمط، بينما المجلية المروسة فى نبتات البيئات المدروسة، حيث قسمت الأنواع حسب هذه التحليلات إلى خمسة مجموعات. مثلت المجموعات الولى، والرابعة، والخامسة بنفس البيئات المدروسة فى الفصائل وحيدة النمط وحيدة النمط وعديد النمط، بينما اختلفت البيئات المدروسة فى على نسبة من التشابه ويمتة 830 فى الفصائل وحيدة النمط و 60.70 فى الفصائل عديدة المط. في حين هاك اى درجة من التتشابه بين نباتات بيئة المستتفعات الماحية والبيئات التالية:

المجلة العلمية لكلية الزراعة _جامعة القاهرة - المجلد (69) العدد الاول (يناير 2018) : 85-98.