Qarun Lake fisheries; Fishing gears, Species composition and Catch per unit effort

Sabry S. El-Serafy¹, Alaa El-Din A. El-Haweet², Azza A. El-Ganiny³ and Alaa M. El-Far³

1- Faculty of Science, Benha University,

- 2- College of Fisheries Technology and Aquaculture, Arab Academy for Science & Technology and Maritime Transport
- 3- Fisheries Division, National Institute of Oceanography and Fisheries.

ABSTRACT

Qarun Lake is a closed salty basin located about 90km southern Cairo Egypt, cover an area of 230km² with annual production of about 3000 tonnes. The present study assessed the lake fishery for better management purpose. Data, information and samples were collected through 42 field trips and 311 fishermen interviews during fishing season (2010-2011). The lake was divided into three sub-areas, east, middle and west. It was found that the fishing gears used in the lake were; 1-Trammel nets with four types differed in their dimensions, mesh sizes and mainly targeting *Mugil* cephalus, Tilapia zillii, Solea spp. and Liza spp. 2- Seine nets with three types that were targeting *M. cephalus*, anchovy and shrimp. 3- Others fishing methods (Fishing aggregation system, traps and hooks) targeting mainly T. zillii. For each gear and methods used, the species composition (target and by-catch) and catch per unit effort were estimated according to sub-area and season. It is realized that middle area was more productive with higher species diversity. The present study recommends prohibiting traps in spring and all seine nets except Gahzl Zardina during summer in west and improving the fish catch and effort statistics for sustainable management of this valuable resource.

Keywords: Qarun Lake, Fishing gear, species composition, CPUE.

INTRODUCTION

Lake Qarun is considered the oldest natural lakes in Egypt, located in about 90km southern Cairo (Fig., 1). It has about 230 Km^2 of water surface with a rich biological diversity including birds, plants and fishes (Fouda, 2012). Lake Qarun became a saline lake in the early 1900s due to decreased freshwater inflow coupled with high evaporation rate. Since the lake was fresh water, its fisheries production contained most of Nile fishes (Faouzi, 1936&1983). By the time, the lake water has undergone drastic changes as its salinity has increased progressively. All fresh-water species with the exception of *Tilapia* spp. and *Anguilla* spp. gradually disappeared from the lake depending on their tolerance to salinity (El-Zarka, 1961&1963). The commercial catch dropped from 4000 tonnes during 1920 to an average of 1 to 2 thousand tonnes in subsequent years. To compensate the decline in fish production, some marine fishes, like Mugil spp. and Solea spp. followed by Sparus aurata, Dicentrarchus labrax and shrimps, were introduced and transplanted to the lake. Some species like, Atherina spp. were accidentally introduced as fry mixed together with mullet fry (Anonymous, 2007). Liza saliens, Solea spp. and shrimps were succeeded to acclimatize and spawn in the lake.

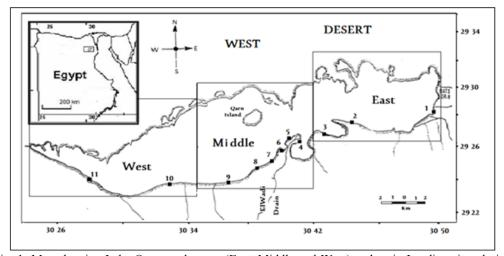


Fig. 1: Map showing Lake Qarun, sub-areas (East, Middle and West) and main Landing sites during the period of study (2010-2011).1) Senoris, 2) Abu-Neema, 3) Shakshouk, 4) Abu-Soliman, 5) Abu-Shanab, 6) Kahk, 7) El-Lokanda, 8) El-Rawashdia, 9) El-Saaida, 10) Ayuob and 11) Qarun.

During 70's, their production ranks at the top of other species, where it contributed more than 50% of lake fisheries production till 1978 (Bishai and Kirollus, 1987). For last 10 years (2002-2011), the average annual catch was about 3000 tonnes (GAFRD, 2012), represented mainly by four fish groups; tilapias, mullets, soles and shrimps (Fig. 2).

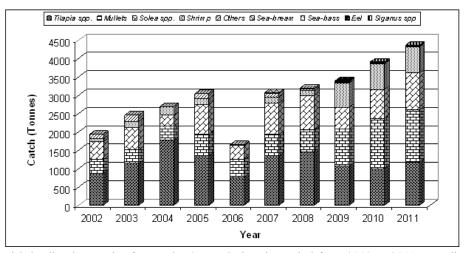


Fig. 2: Fish landing by species from Lake Qarun during the period from 2002 to 2011 according to GAFRD (2002-2011).

The present study aims to describe the general features of Lake Qarun fisheries and to assess the fishing activities in this important water body.

MATERIAL AND METHODS

Fishing activities in Lake Qarun were investigated during the period from July 2010 to April 2011 while May, June and January were closed time for fishing. The lake was divided into three sub-areas; the east, middle and west. Forty two field trips were conducted in the three sub-areas at the early morning and 311 fishermen were

interviewed during the period of study. Information about fishing gears and methods; mesh sizes, height and length of nets were recorded. Moreover, information about boats; their length, and number of fishermen per boat as well as the fishing grounds were collected. The catch and species compositions of each boat in each sub-area were investigated. Fishes from different types of fishing gears and methods were collected and identified to species level (according to Whitehead, 1986 and Fish Base, 2012). Fish total length in cm (distance from the tip of snout to the end of the caudal fin) and total weight to nearest milligram were measured.

Catches from at least three boats used the same fishing gear were averaged, and the total catches were standardized to daily catch per unit effort defined as weight of fish in Kg per 100 meter net length (kg/100m net/day) or Kilogram per haul (kg/haul) for beach seine. On the other hand, to estimate the catch per unit effort according to fishing boat, the total fish landed was divided by the number of actually fishing days to get the average total catch per day and then the result divided by number of active fishing boat to estimate catch per unit effort as kilogram per boat per day (Kg/boat/day).

RESULTS AND DISCUSSION

Fishing boats and fishermen: About 615 woody non-motorized fishing boats were operated in the lake during the period of study. Most of them (525 boats) operating in the middle part of the lake. Four fishermen were working on each boat, with an age ranged from 13 years to 60 years old most of them (65%) in middle age (15-35 years), this could consider as socio-economic indicator in the fishing community around the lake (healthy and promising sector).

Fishing gear and methods used in Qarun Lake were classified into three categories (Table 1).

	between blackets during me period of study (2010 to 2011).							
				Dimer	nsions	Mesh size	Target species	
Fishing gear type		Local name	Filament	Length (m)	Height (m)	(mm)	(mean length/cm)	
el Nets	Flathead Mullet Trammel net.	GhazlBory	Monofilament	600 - 1000	6.0- 10.0	Inn.: 25- 41.7 Out.: 63- 100	<i>M. cephalus</i> (38.37)	
	Tilapia Trammel net.	GhazlBolti	Monofilament	200-1000	1.2-4.0	Inn.: 22-29.4 Out.: 62.5-90.9	T. zillii (14.33)	
Trammel	Soles Trammel net.	GhazlMossa	Monofilament	600-3000	0.65-1.5	Inn.: 20.8- 29.4 Out.: 62.5- 85.2	Solea spp. (17.06)	
L	Leaping mullet Trammel net.	GhazlFahhar	Monofilament	150-750	2.0-3.5	Inn.: 19.2-25 Out.: 65.8-83.3	Liza spp. (20.09)	
Nets	Beach seine (1)	Gorafat Zardina	Knotted-twisted multifilament	150 - 300	1.5 - 3.0	8.3	E. encrasicolus (7.28)	
Seine No	Beach seine (2)	GorafatBory	Braided knotless multifilament	200-500	10-35	23.8 - 31.3	M. cephalus (36.50)	
Se	Boat seine	Hattata	Knotted twisted multifilament	150 - 300	1.5 - 3.0	8.3	<i>T. zillii</i> (9.67) <i>Solea spp.</i> (12.33)	
Others fishing methods	Fish aggregating system (FAS)	Heml	Multifilament	8	4	25	T. zillii Anguilla spp.	
	Traps	Goaby	Mono or multifilament	0.5 diameters.	1.0 m height	21-28	T. zillii	
	Hooks	Sennar	Line with 3 to 5 hooks.	J-shape	15-16 in size.		T. zillii	

Table 1: The main fishing gears and methods used in Qarun Lake, target species and their mean length between brackets during the period of study (2010 to 2011).

1-Trammel net: The main gear used which composed of three nylon monofilament panels joint together by the upper and lower rope; the outer two panels have larger mesh size and the wider inner panel with smaller mesh size. The upper rope has floats and the lower one has leads. This net was classified into four types according to their target species and specifications:

- a) Flathead grey mullet Trammel net, *Ghazl Bory*. It is used in fishing ground deeper than 5 meters and set over night in the water. It is targeting *Mugil cephalus* while *Solea spp., Tilapia zillii, Dicentrarchus labrax* and *Engraulis encrasicolus* are considered by-catch.
- b) Tilapia Trammel net, *Ghazl Bolti*. It is used in fishing ground ranged from 3 to 4 meters depth. It set in the water over night or spread in day. It is working mostly in east and middle of the lake and targeting *Tilapia zillii* while *E. encrasicolus*, *Solea spp., Liza ramada* and *Liza saliens*, are caught as by-catch.
- c) Soles Trammel net, *Ghazl Mossa*, It set in the water mostly over night. This net is working mostly in middle and west of the lake and targeting sole fishes while *E. encrasicolus*, *T. zillii*, *M. cephalus* and *Liza spp.* are caught as by-catch. This type had similar characters and mesh size of that noted by Ferretti& Froglia (1975) and Vallisneri *et al.* (2000) in Adriatic Sea.
- d) Leaping mullet Trammel net, *Ghazl Fahhar*. This net present only in the middle of the lake at depth up to 5 meters and targeting *Liza* spp. while *E. encrasicolus*, *T. zillii* and *Solea spp.* are consider as by-catch. The gear design is matched to its target species, therefore the target species contributed for at least 47% of the gear total catch.

2- Seine Nets (*Ghazl Ahmar*): A seine is fishing net consists of a net panel with two wings; the wings end with a bag (bunt) and connected to a hauling rope ended with woody rods. Wings and the bunt are always multifilament (usually had small mesh size) hanged vertically in the water. In Qarun Lake such nets can be categorized into three types:

- a) Beach Seine (1), *Gorafat Zardina*. It is a seine net operating from the shore line, the net bunt in the center and drag lines are towed simultaneously from the beach. It is mainly targeting Anchovy fish and usually using in the south beach of the lake.
- b) Beach Seine (2), *Gorafat Bory*. The bag is located in the net side and the net has no hauling rope, fixed directly by a woody rod in the beach from the bag net side. The net mesh size mostly 29.4mm, it is targeting *Mugil cephalus* and by-catch *Sparus auratus* and *T. zillii*.
- c) Boat Seine, *Hattata*. Its design is typically that of *Grafat Zardina*, except the net is dragged completely on in the water by an anchored boat, it is caching small soles and tilapia (<15 cm), and shrimps (Fig. 3).
- 3- Others Fishing Methods; these methods include:
- a) Fish Aggregating System (FAS), *Heml*. This method is depending on an artificial substrate (bands of tree branches) set by a weight in muddy shallow water for three months. Then the aggregated fishes caught by small seine-like net every three days. It is mainly using to catch tilapia and eels.
- b) Traps (*Goaby*). Cylinder basket of mono or multifilament or wire with one meter height, 0.5m diameters and 21mm mesh size. They are set in shallow water and occasionally use in early spring to catch tilapia species.
- c) Hooks (*Sennar*). Fishers setting on a boat or a floating plate in deep water depth (3 7m) using 3 or 5 J-shape hooks joint to monofilament line. Hooks are using mainly in summer targeting tilapia species, using shrimp as bites catching about 0.5kg fish per day for fisherman.

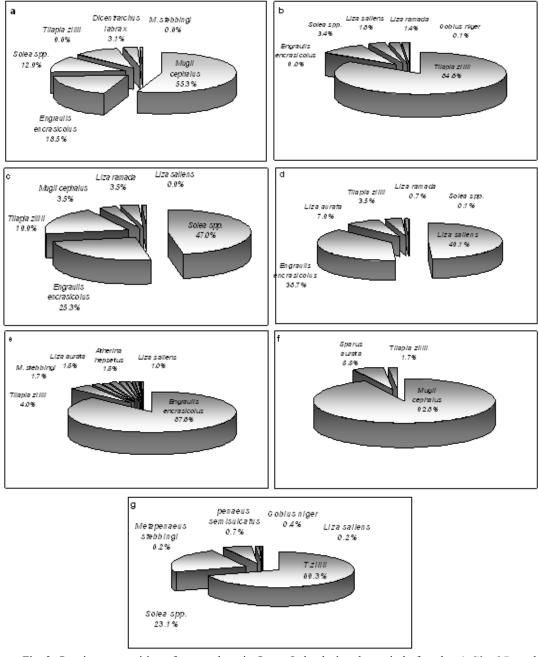


Fig. 3: Species composition of trammel net in Qarun Lake during the period of study; a) *Ghazl Bory*, b) *Ghazl Bolti*, c) *Ghazl Mossa*, d) *Ghazl Fahhar* e) *Gorafet Zardina*, f) *Gorafet Bory* and g) *Hattata*.

Species composition according to lake area: in the present study, Qarun Lake was divided into three sub-areas. The species composition for the mostly used gear was recorded for each sub-area {East (E), Middle (M) and West (W)} during summer and winter as following:

a) In East sub-area: *Mugil cephalus* contributed about 81.1% and 38.1% of the catch of *Ghazl Bory*, while *Tilapia zillii* contributed about 100% and 84.4% of *Ghazl Bolti* catch during summer and winter respectively. *Ghazl Mossa* caught *Solea* spp. (25.9%) and *T. Zillii* (74.1) in summer and *Solea* spp. (21.5%) and *E. encrasicolus*

(76.1%) during winter. Gorafat Zardina caught E. encrasicolus (65.6% & 99.0%) and Atherina hepsetus (19.7 & 0.5%) during winter and summer respectively. The others species caught by these gears contain M. Stebbingi, P. semisulcatus, Gobius niger and Liza saliens. Ghazl Fahaar, Grafat Bory and Hattata are rarely used in this sub-area. Although, East is the most productive of phytoplankton and zooplankton (Konsowa, 2007 and Fathi& flower, 2005), it is poor in fish variety and production due to the waste water of El-Buts drain that loaded with great amount of clay, very fine particles of sand and sewage (Hussein et al., 2008).

- b) In Middle sub-area: *M. cephalus* (10.7 %), *T. zillii* (22.7%) and *Solea spp.* (66.7%) caught by *Ghazl Bory* in summer and *M. cephalus* (32.3%), *T. zillii* (1.9%) and *E. encrasicolus* (55.7%) in winter. During summer, *Ghazl Bolti* caught *T. zillii* (89.9%), *L. saliens* (9.0%) and *T. zillii* (61.2%), while during winter; it caught *E. encrasicolus* (25.5%) *Solea spp.* (6.5%), and *L. ramada* (6.8%). *Ghazl Mossa* caught *Solea spp.* during summer, while it caught *Solea spp.* (45.5%), *E. encrasicolus* (22.7%), *L. ramada* (18.2%), *T. zillii* (9.1%) and *L. saliens* (4.5%) during winter. *Ghazl Fahhar* caught during summer *L. aurata* (80.0%) and *L. saliens* (20.0%) while *E. encrasicolus* (42.6%), *L. saliens* (30.2%) and *L. ramada* (24.8%) caught during summer. *Grafat Zardina* caught *E. encrasicolus*, *T. zillii* and *Sorthedon galileous* during summer, while it caught *E. encrasicolus*, *T. zillii* and *L. saliens* during winter. *Grafat Bory* in this area was used only during summer. Other species like *Gobius niger*, *M. stebbingi*, *A. hepsetus*, and *P. semisulcatus* was recorded.
- c) In West sub-area: *M. cephalus* (68.1 %), *M. stebbingi* (10.8 %) were caught by *Ghazl Bory* during summer and only *M. cephalus* during winter. *Ghazl Bolti* caught *T. zillii* (84.4 %) and *Solea spp.* (9.4 %) during summer and it rarely used during winter. *Ghazl Mossa* caught only *Solea spp.* during summer, while *Solea spp.* (77.8 %) and *T. zillii* (22.2 %) during winter. *Gorafat Zardina* caught *E. encrasicolus*, *M. stebbingi*, and *P. semisulcatus* during summer, and *E. encrasicolus*, *L. aurata* during winter. *Grafat Bory* is widely used and it caught *M. cephalus*, *Sparus auratus* and *T. zillii*. Also *Hatatta* widely used in this area. Others species like crabs, sea-horse were recorded in this sub-area (Table 2).

Length frequency of target species: Fig. (4) shows the length frequency percentages of dominant fish species in the lake catch. The peaks of the distribution of these species were 12, 15, 35, 18 and 8cm for *T. zillii, Solea spp., M. cephalus, L. saliens* and *E. encrasicolus* respectively. High frequency percentages of important fishes were under size (relatively small fishes). This possibly due to the use of seine net with small mesh sizes. The stocks of many species were undergoing an overexploitation in Qarun Lake (Anonymous, 2007). The relationship between fishing pressure and the shift in growth rates condition, ages, sizes of reproduction and maturity is widely known (Holman *et al.*, 2009). Using of gears like beach seines and boat seine that catch many small fishes, reduce the catch of other gear types that select larger and more species-specific targets (McClanahan, 2005).

Catch per unit effort (CPUE): According to fishing gears CPUE shows a higher values in winter for gears operated far from coasts *Ghazl Bory* (2100 g/100m/day), *Ghazl Bolti* (5000 g/100m/day) and *Ghazl Mossa* (1448 g/100m/day), while higher values of CPUE were recorded during summer in gears that operated close to the coast like *Grafat Zardina* (470 kg/haul), *Grafat Bory* (16.42 kg/haul) and *Ghazl Fahhar* (3333 g/100m/day) (Table 3). These results may be attributed to the active movement of anchovy, in the water surface layer during its spawning season in low temperature (around 14 C°) (Lluch- Belda *et al.* (1991), Bellier *et al.* (2007) and Zarrad *et al.*

(2012). For *Goaby*, each trap caught about 0.350 kg, while for hooks CPUE was calculated as 5.0 kg/fisherman/day.

d	uring the period study (2010-2011). East		Mic	dle	West	
Gear	Species	summer winter		summer	winter	summer	winter
	Mugil cephalus	81.1%	38.1%	10.7%	32.3%	68.1%	100.0%
بر (]	Tilapia zillii	10.8%	47.6%	22.7%	1.9%		
Trammel net (1) <i>GhazlBory</i>	Solea spp.	8.1%		66.7%		29.8%	
	Engraulis encrasicolus		14.3%		55.7%		
	Metapenaeusstebbingi					2.1%	
	Dicentrarchus labrax				10.2%		
<u> </u>	Tilapia zillii	100.0%	84.4%	89.9%	61.2%	81.1%	
et (2) Iti	Solea spp.		9.4%	1.1%	6.5%	1.0%	
Trammel net (2) <i>GhazlBolti</i>	Engraulis encrasicolus		5.7%		25.5%	16.9%	
umm Gha	Liza ramada				6.8%	1.0%	
Tra	Liza saliens			9.0%			
	Gobius niger		0.5%				
	Solea spp.	25.9%	21.5%	100.0%	45.5%	100.0%	77.8%
Trammel net (3) <i>GhazlMossa</i>	Engraulis encrasicolus		76.0%		22.7%		
el ne Mos	Tilapia zillii	74.1%	2.4%		9.1%		
ammel net (3 <i>GhazlMossa</i>	Mugil cephalus						22.2%
Trai G	Liza ramada				18.2%		
	Liza saliens				4.5%		
(† .	Engraulis encrasicolus				42.6%		
hhan	Liza saliens			20.0%	30.2%		
Trammel net (4) GhazlFahhar	Liza ramada				24.8%		
ramı Gha:	Tilapia zillii				2.2%		
Ţ	Soleaspp				0.1%		
	Liza aurata			80.0%	0.2%		
Beach seine (GorafatBoi	Tilapia zillii					1.5%	6.7%
3each Gora	Mugil cephalus				100.0%	90.9%	93.3%
ще	Sparus aurata					7.6%	
	Engraulis encrasicolus	65.6%	99.0%	45.2%	94.0%	52.2%	71.8%
	Tilapia zillii	5.8%		29.8%	2.6%	3.2%	
	Liza saliens		0.5%		1.4%		
	Atherina hepsetus	19.7%	0.5%	1.9%	0.9%		
()	Mugil cephalus				0.7%		
ne (2 rrdin	T. Puta				0.3%		
n sei atZa	Gobius niger	1.1%		3.4%		0.4%	
Beach seine (2) GorafatZardina	crab					0.8%	
B C	Sarotherodon galilaeus			10.7%			
	Solea spp.			6.0%		10.1%	
	Metapenaeusstebbingi	7.2%		2.7%		29.3%	
	Penaeussemisulcatus	0.6%		0.2%		4.0%	
	Liza aurata						27.5%
	Sea horse						0.1%

Table 2: Species composition of deferent fishing gears used in Qarun Lake according to area and season during the period study (2010-2011).

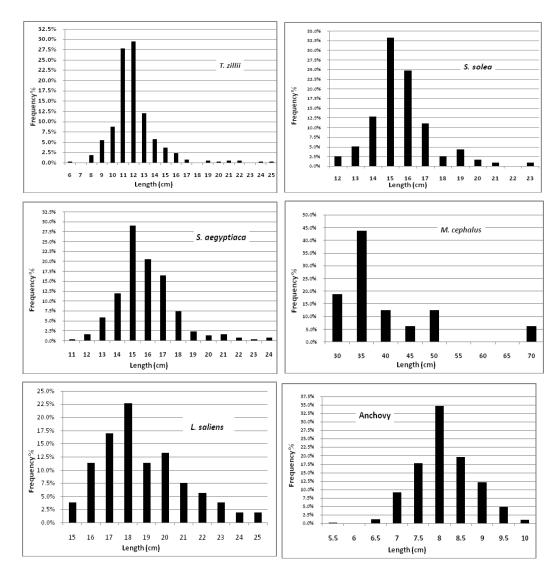


Fig. 4: size composition of target species occurring in fish landing ofQarun Lake during the period of study (2010-2011).

ing the period study (2010-2011).								
	Sub-area	CPUE (g/100m net/day)						
	Sub-area	East		Middle		West		
	Season Fishing gea	summer	winter	summe	winter	summe	winter	
	Trammel net (1) GhazlBory	714.3	2100.0	966.3	752.9	1413.5	1756.9	
	Trammel net (2) GhazlBolti	990.9	5000.0	1151.3	1675.0	415.0	2411.5	
	Trammel net (3) GhazlMossa	187.5	450.0	266.7	667.0	1350.0	1448.0	
	Trammel net (4) GhazlFahhar	-	-	3333.3	3010.2	-	-	
		CPUE (kg/haul)						
	Beach seine (1) GorafatZardind	200.0	350.0	143.0	300.0	470.0	450.0	
	Beach seine (2) GorafatBory	-	-	-	8.500	16.417	3.750	

Table 3: Catch per unit effort (CPUE) for deferent fishing gears and methods used in Qarun Lake during the period study (2010-2011).

According to GAFRD fish statistics (2002-2011), CPUE has an average of 29.286 kg/boat/day and this value is higher than that recorded as 15-20kg by Shalloof

(2009) in the lake. Although Qarun Lake considered as a highly eutrophic (Mageed, 2009), its catch per unit area showed that, the lake fish landing per acre (53.36 kg/acre/year) is poor comparing with some other Egyptian lakes, e.g. like Borullus (480.35 kg/acre/year), Edku (455.24 kg/acre/year) and Maruit (3465.06 kg/acre/year) lakes for the last ten years (2002 to 2011). Fig. (5) shows the catch per unit area (CPUA) for most of Egyptian lakes as well as their landings recorded by GAFRD (2002-2011) and lakes area according EEAA (2005). The environmental parameters, physic-chemical and blooming phenomenon may have an impact in fish production potential (Abou El-Gheit *et al.*, 2012).

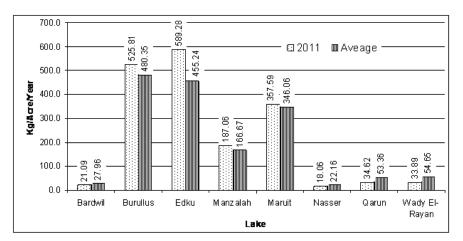


Fig. 5: Catch per unit area (CPUA) for some Egyptian lakes, during 2011 and average during the last ten years (2002-2011).

CONCLUSION

Poor fish production in Qarun Lake is a direct result of implementation of irrational and unevaluated policies to the lake. To maintain and develop the lake fisheries, the following steps should be considered: a) Improve the water quality of the lake particularly treatment of discharged water of El-Bats drain .b) Encourage fish transformation specially, *Mugil cephalus, Sparus auratus* (Sea-bream) and *Dicentrarchus labrax* (Sea-bass). c) Prohibit seine nets, especially *Hattata and Heml* while *Goaby* should be banned during summer (tilapias spawning season). d) Allow using *Ghazl Zardina* with only 150m drag rope and 150m net length in the western part during summer. e) Improve the catch statistical methods by GFARD.

REFERENCES

- Abou El-Ghaeit, E. N; Abdo, M. H.And Mahmoud, S. A. (2012). Impacts of blooming phenomenon on water quality and fishes in Qarun Lake, Egypt. Inter. J. Envir. Sci. & Eng. (IJESE) 3: 11-23.
- Anonymous (2007). Trands of biological parameters of Lake Qarunecosystem. Nat. Inst. Oceano. Fish. (NIOF), Final report, submitted to CDM Company Internat. INC.
- Bellier E., Planque B. and Petitgas P. (2007): Historical fluctuation in spawning location of anchovy (*Engrauilisencrasicolus*) and sardine (*sardine pilchardus*) in the Bay of Biscay during 1976-73 and 2000-2004. Fisheries Oceanography, 16 (1): 1-15.

- Bishai H. M and Kirolus, S. Y (1988). Net selectivity of *Solea vulgaris*, Quesel, in Lake Qarun, Egypt. Bull. Fac. Sci., Cairo Univ., 56: 209-219.
- EEAA, Egyptian Environmental Affairs (2005). 1st National conference on Egyptian lakes report. 10th April, 2005. Ministry of State for Environmental Affairs. 206pp.
- El-Zarka, S. E. (1961): Tilapia fisheries investigations in Egyptian lakes. II: A biological study of the fisheries of *Tilapia zillii* in Lake Qarun. *Notes and memoirs* No. 66: 44 pp.
- El-Zarka, S. E. (1963): Acclimatization of *Solea vulgaris* in Lake Qarun, Egypt. J. Cons. Perm. Int. Explor. Mer. 28: 126-136.
- Fathi, A. A. and Flower, R. J. (2005):Water quality and phytoplankton communities in Lake Qarun (Egypt). Aquatic Sci. Res. across boundaries, Vol. 67 (3):1015.
- Faouzi, H (1936). Successful stocking of Lake Qaroun with mullets (*Mugil cephalus*, Linn., and *Mugil capito*, Cuv.) from the Mediterranean. Int. Rev. Hydrobiol.., 33:434-439.
- Faouzi, H (1938).Rapports sur les pecheriesd'Egypt en 1935.Ministeredu Commerce et de l' Industrei. 133p.
- Ferretti, M. and Froglia C. (1975). Results of selectivity experiments, made with different trawls, on more important Adriatic demersal fish. Quadernid el Laboratorio di Tecnologiad ella Pesca, 2: 3-16.
- FishBase Program (2012). Froese, R. and Pauly, D.: Concepts, design and data sources. www.fishbase.org.
- Fouda, M. (2012). Information Sheet on Ramsar Wetlands (RIS) 2009-2012 version, http://www.ramsar.org/ris/key_ris_index.htm.
- GAFRD (2012): Annual fishery statistics report. General Authority for Fish Resources Development. Cairo, Egypt.
- Holmen J, Vollestadt LA, Jakobsen KS, Primmer CR (2005).Cross-species amplification of zebrafish and central stoneroller microsatellite loci in six other cyprinids." J. Fish. Biol. 66:851–859.
- Hussein, H.; Amer, R.; Gadallah, A.; Refaat, Y. and Abdel-Wahab, A. (2008).Pollution monitoring for Lake Qarun.*Adv. Environ. Biol.*, 2 (2): 70-80.
- Konsowa A. H. (2007).Phytoplankton evolution in a shallow hypertrophic saline lake. Al-Azhar. J. Pharm. Sci., 32: 109-122.
- Lluch-Belda, D.; Lluch-Cota, D. and Schwartzlose, R. A. (1991). Sardine and anchovy spawning as related to temperature and upwelling. *Cal. COFI. Rep.*, 32: 105-111.
- Mageed A. A. (2009). The effect of some environmental factors on zooplankton community biodiversity in Lake Qarun, Egypt. African Journal of Aquatic Science, 30(2): 195–200.
- McClanahan, T. R. (2005). 'Challenges and accomplishments towards sustainable reef fisheries' Coral Reef Conservation pp.147-182 London: Cambridge University Press.
- Shalloof, K. A. Sh. (2009). Some Observations on Fisheries Biology of *Tilapia zillii* (Gervais, 1848) and *Solea vulgaris* (Quensel, 1806) in Lake Qarun, Egypt. World J. Fish & Marine Sci., 1 (1): 20-28.
- Vallisneri, M.; Piccinetti C.; Stagni, A.M.; Colombari, A.; and Tinti, F. (2000).Dinamica di popolazione, accrescimento, riproduzione di *Solea vulgaris* (Quensel1806) nell'alto Adriatico. Biol. Marine Mediterranean, 7: 65-70.

- Whitehead, P. J.; Bauchot, M. L.; Hureau, J. C.; Nielsen, J. and Tortonese, E. (1986): Fishes of the North-eastern Atlantic and the Mediterranean. Vol. II. UNESCO. Fish. N-e. Atl. and Mediterranean: 517-1007.
- Zarrad R., Alemany F., Jarboui O., Garcia A., and Akrout F. (2012). Comparative characterization of the spawning environments of European anchovy, *Engraulis encrasicolus*, and round sardinella, *Sardinella aurita* (Actinopterygii: Clupeiformes) in the eastern coast of Tunisia. Acta *Ichthyologica et Piscatoria* 42(1):9–19.

ARABIC SUMMRY

مصايد بحيرة قارون؛ طرق ومعدات الصيد، التركيب النوعى والمصيد لكل وحدة جهد

صبري الصيرفي'، علاء الدين الحويط'، عزة الجانيني" وعلاء الفار" ١- كلية العلوم، جامعة بنها ٢- كلية تكنولوجيا المصايد والأستزراع المائي، الأكاديمية العربية للعلوم والتكنولوجيا والنقل البحري ٣- شعبة المصايد، المعهد القومي لعلوم البحار والمصايد.

تعد بحيرة قارون (منطقة الدراسة) حوض مغلق من المياه المالحة، تقع على بعد حوالي ٩٠ كم جنوب القاهرة وتغطي مساحة ٢٢٢كم ليبلغ متوسط الإنتاح السمكي في البحيرة حوالي ٢٠٠٠ طن سنوياً. وتهدف هذه الدراسة إلى تقييم مصايد هذه البحيرة وتقديم مقتر احات لإدارة أفضل لتلك المصايد. وقد تم تجميع البيانات، المعلومات والعينات من خلال ٤٢ رحلة ميدانية و ٢١١ مقابلة للصيادين في البحيرة خلال موسم الصيد (٢٠١٠-المعلومات والعينات من خلال ٤٢ رحلة ميدانية و ٢١١ مقابلة للصيادين في البحيرة خلال موسم الصيد (٢٠١٠-المعلومات والعينات من خلال ٤٢ رحلة ميدانية و ٢١١ مقابلة للصيادين في البحيرة خلال موسم الصيد (٢٠١٠-المستخدمة هي؛ ١ – شباك المحير (الكنار) ويجود منها أربعة أنواع تختلف في المواصفات تبعاً لأنواع الاسماك المستخدمة هي؛ ١ – شباك المحير (الكنار) ويجود منها أربعة أنواع تختلف في المواصفات تبعاً لأنواع الاسماك المستهدفة. وتستهدف هذه الشباك أسماك البوري والأنشوجة والجمبري. ٣ – طرق اخرى للصيد (نظام الصيد أحمر) ومنها ثلاثة أنواع تستهدف أسماك البوري والأنشوجة والجمبري. ٣ – طرق اخرى للصيد (نظام الصيد بالتجميع ،الفخاخ والسنار). وقد تم تحديد التركيب النوعي (المستهدف والمصيد الجانبي) لكل الطرق وأساليب الصيد المستخدمة وأيضاً المصيد لكل وحدة جهد تبعاً للمنطقة الفر عية والموسم. وقد تبين أن المنطقة الوسطى الصيد المستخدمة وأيضاً المصيد لكل وحدة جهد تبعاً للمنطقة الفر عية والموسم. وقد تبين أن المنطقة الوسطى الصيد المستخدمة وأيضاً المصيد لكل وحدة جهد تبعاً للمنطقة الفر عية والموسم. وقد تبين أن المنطقة الوسطى الصيد المستخدمة وأيضاً المصيد لكل وحدة جهد تبعاً للمنطقة الفر عية والموسم. وقد تبين أن المنطقة الوسطى الصيد راحيد إلى أنواع الجرافات راحيات أحمر الموسميد الجابي والموسمي والموسمي المنطقة الوسطى حالم المين أحمر الموسمي والأندوسي والأدوسي والأدمية والموسم. وقد تبين أن المنطقة الوسطى الصيد أمستخدمة وأيضاً المصيد لكل وحدة جهد تبعاً للمنطقة الفر عية والموسمي وقد تبين أن المنطقة الوسطى الصيد أحمل المورد الفخاخ في الربيعة والماتمات العراف الوالي الموسم والوراد الموسم والوران المولي الموسمي الموسمي والموسمي الموسي المون والموسمي الموسمي أدوات الموسمي والموسمي وقد تبين أرال الموسمي الموسمي الموسمي الموسمي الموسمي أدوات الموسمي وار الإحماء المماتية الموسمي ال