

ENGINEERING RESEARCH JOURNAL (ERJ)

Vol. 1, No. 51 Jan 2022, pp.138-157 Journal Homepage: erj.bu.edu.eg



Cultural Heritage Management and Sustainable Tourism in Historical Cities (Case study: Durrat Al Nil Park, Station square and the old tourist market in the historical Aswan City – Egypt)

Asst.Prof. Dr. Ahmed Awaad Gomaa Awaad

Assistant Professor, Department of Architectural Engineering, Faculty of Engineering in Shubra, Benha University

Abstract

This paper aims to study cultural heritage management and sustainable tourism in historic cities and display the Experiment of the historical Aswan city in Egypt to rehabilitate and develop Durrat Al Nil Park, the Station Square, and the Old Tourist Market. This is presented through a theoretical study of the cultural heritage management's concept and its stages in integration with the principles of sustainable tourism, commercial, historical markets, and streets. As these sites are one of the most valuable sites in city centers, to reach a successful relationship between human and his needs, whether as a tourist or a resident in the city; and a sustainable visual image of the historical cities. As a result, similar criteria between cultural heritage management and sustainable tourism will be easily set to develop the historical cities' downtowns. These criteria help to prepare a field study to develop Durrat Al Nil Park, the Station Square, and the Old Tourist Market within 2020-2021, as Aswan city was chosen with another 30 cities all over the world to win Guangzhou International Innovation Award for civilized innovation. Also it will help to analyze before and after the development. This paper is carried out within these criteria and principles of cultural heritage management, to see if they are matching to reach an approach that helps to reserve the sustainable visual image of the city and the authenticity of its heritage within the framework of cultural heritage management concepts and sustainable tourism.

Keywords: Cultural Heritage; Cultural Heritage Management; Sustainable Tourism; Aswan City.

Introduction

Aswan is one of Egypt's most historically valuable cities, which locates on the shores of the Nile River, as it has some of the most famous and significant archeological places (for example: the temple of Philae, Abu Simbel, and Kom Ombo). Therefore, there are many challenges to develop such an important historic urban area because it is necessary to find the balance between protecting the cultural heritage and meeting the needs of the residents and the visitors now and in the future.

Developing this city requires extreme caution because such historical cities are witnesse and symbol of a country's history and act as an identity among other countries and nations. So, poor planning causes to damage and lose these amazing culture and identity. As a result, this research will help to find the optimal approach for developing this important city. The research procedures will include collecting data about cultural heritage of this city and how to integrate with the principles of sustainable tourism. The research will too collect data about commercial and historical markets; as one of the important and influential places in the city. A mutual set of rules and a specific criterion were set to be followed to compromise a successful relationship between people and their needs whether are tourists, city residents, or employees to achieve the targeted sustainable visual balance in this historical remarkable city.

1.1. Research problem

Historic cities such as Aswan in Egypt suffer from urban deterioration and inappropriate visual image with its historical value, especially in public squares and important areas such as Durrat Al Nil park. This park has two different views, the governorate building, the Nile River, as well as the station square. As well as, the tourist market, which is considered one of the most important attracted place for tourists in the city, because of its popularity for the retail trade of local Aswan products (such as spices, perfumes, nuts, and souvenirs). Thus, such an important city requires studying it to reach a balanced and decent visual image that reflects the value of this important historic city.

1.2. Research Aim

Achieving standards that help in the visual reformulation of important areas (such as squares and public areas) in historical cities such as Aswan, Egypt, within the framework of cultural heritage management and sustainable tourism.

1.3. Research Methodology

The research depends, first, on the inductive approach in the theoretical study to reach specific criteria that help in achieving a decent visual image in the important areas of historical cities within the framework of the sustainable cultural heritage management of the touristic streets. Second, the analytical method is applyed to study valuable places in the historical city of Aswan in Egypt (such as Durrat Al Nil park, the station square, and the tourist market), finally, the collected data are analyzed through the criteria excluded from the theoretical studiy, and this is to reformulate the visual image of the important places in Aswan such as a sustainable touristic areas.

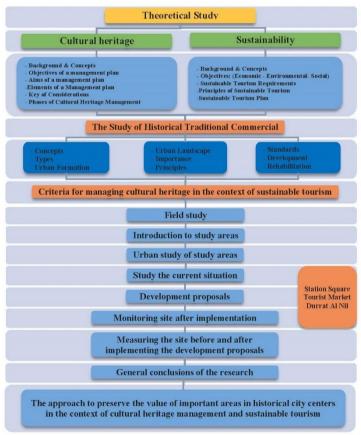


Fig 1. Shows the research methodolgy (researcher, 2021)

1. Cultural heritage management

Conservation of historic places is essential; the concept of cultural heritage management is based upon the insurance of the effective protection for the historical and cultural values for current and future generations and delivering grand benefits to the society. Conserving heritage locations are very resourceful for anyone responsible for the management of these culturally valuable places (UNESCO,2013) (IUCN. 2008).

According to the UNESCO's world heritage resource manual (2013), all heritage management systems have nine basic common characteristics that are grouped into three processes (planning, implementation, and monitoring); three elements (Legal Framework, institutional framework, and resources); and three results (outcomes, outputs, and improvements). these nine components operate at the macro level such as (the legal framework) and others at a site or regional level such as (the heritage processes), the elaboration of the three groups are:

Definiton of the three processes:

- Planning: comprehending the decision-making process and deciding the objectives, necessary actions, and the timeframe corresponding to the community requirements.
- Implementation: investigating the planned actions to deliver the prerequisite objectives, making changes midway to the actions, and how and when to take the necessary.
- Monitoring: collecting and analyzing data to examine the effectiveness of the management system to achieve the right results.

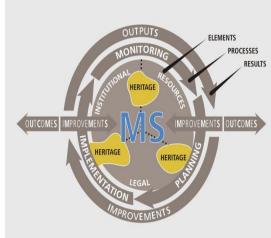


Fig 2: definitions of the three process. (UNESCO, ICCROM, ICOMOS and

Definiton of the three elements:

- Legal Framework: it defines what heritage is and the criteria for its preservation and management, usually through legislation.
- Institutional Framework: setting the operational structure and working methods to provide the required action as planned.
- **Resources:** creating operational capacity and facilitate processes by knowing the financial and intellectual inputs.

Defining the three results:

- Outcomes (Achieving Objectives): the aim is to focus on the outcomes to check if the management system is achieving its objectives.
- Outputs (Deliverable Results): setting the operational structure and working methods to provide the required action as planned.
- Improvements to management systems: this is done by collecting feedback, monitoring processes, and
 assessing outputs and outcomes, the continuous improvement process leads to achieving more effectiveness and
 efficiency.

1.1. Aims of Management Plan

The aims of management plans for places of high cultural heritage importance are wide-ranging, but some aims are significant for the creation of effective management plans (OEH.2017) (DECCW.2010):

Encouraging long-term protection of the cultural values of the city.

Helping city residents to protect and preserve areas of high worth to them.

Discovering the complications facing (residents, tourists, employees) and coming up with suitable resolutions. Increasing and promoting greater outcomes for the communities.

1.2. Elements of Management Plan

The management plans of cultural sites include some key elements that are put together to ensure the collection of enough data about the sites, its complications, areas of high importance and risks that threaten the safety of the city. Some of these elements are (OEH.2017) (DECCW.2010):

A statement of the cultural values of the site.

An assessment of the risks that threaten the safety of the city and effective solutions for them.

A study of the land uses of the site.

Appropriate fire regimes.

A study of the activities and a map for their locations in the site.

Ensuring that the local communities and tourists are encouraged to continue visiting the place.

Landscape areas should be protected, restored and beautified.

Road and pedestrian planning to ensure effective walkthrough and user experience in the site.

A monitoring and recording process for the site and its nature.

1.3. Key considerations

When designing a management plan, a diversity of users, local community needs, cultural context, more social, economic, and environmental factors should be deliberated. A value-led management system must be adopted assessing the cultural setting of the site and the intangible qualities embodied in it, with clarity and coordination to ensure the protection of ongoing and future activities. The management system needs to be sufficiently flexible to deal with unpredictable events, such as natural disasters or instabilities in human or financial resources available to it, to always be risk prepared and prevent the growth of disasters (DECCW.2010).

A shared understanding of the city and its significance by all those involved in the management process can drastically change how the functions of the management system are settled; it makes heritage processes more responsive and delivers outputs and outcomes that are better aligned with the actual needs of the property and its

residents; establishing an active role for heritage in sustainable development delivers numerous benefits, enabling the management system to balance different and competing needs more effectively, and to locate new forms of support that are likely to reinforce the heritage values.

1.4. Phases of Cultural heritage management

Cultural heritage management systems contain four main phases that some up the whole management process, starting with knowing and understanding the site, (its important areas, constraints, etc.), planning and implementing the management system, monitoring and evaluating the site before and after the implementation of the management system. following that developing the aspects that need improvement, after that comes the phase of reporting and communicating cultural heritage performance to areas of management. In the bellow chart, the four phases of cultural heritage management are thoroughly explained as the shown figure (3) (Bradshaw, E., Bryant, K., Cohen, T., Brereton, D., Kim, J., Gillespie, K., & Lilley, I. 2011).

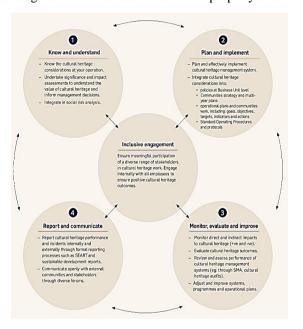


Fig 3: Shows the phases of cultural heritage management . (Bradshaw, E., Bryant, K., Cohen, T., Brereton, D., Kim,

2. Sustainable tourism

The World Tourism Organization defines sustainable tourism in the following manner: "Tourism that takes full account of its current and future economic, social and environmental impacts, addressing the needs of visitors, the industry, the environment, and host communities." (UNWTO.2017) Sustainable tourism has three essential objectives, namely:

Economic: The economic principles of sustainable tourism are summed up in the production of goods and services, with the aims of improving the economic well-being of residents through providing more job opportunities, which helps in the generation of economic profit for local people. (Bradshaw, E., Bryant, K., Cohen, T., Brereton, D., Kim, J., Gillespie, K., & Lilley, I.2011). In addition to, strengthening tourism and its development, because of the foreign direct investment and exchange it generates. Also, maximizing developmental benefits and building partnerships that minimize and share risk (Dumbraveanu,2007) (Holden,2005).

Environmental: The environmental principles of sustainable tourism aim to minimize negative human impacts on the city to keep it in good shape for current and future generations, in addition to preserving the natural and cultural areas; which promotes the continuity of cultural, religious, and social practices. Also, one of the most important aims of environmental sustainability is promoting the efficient use of resources whether touristic, economic, cultural, etc (McKercher, 2003).

Social: The social principles of sustainable tourism aim to allow communities to pursue more meaningful tourism experiences, promote visitor cultural observation, education awareness, meaningful encounters with people, heritage, and enhancing residents' capabilities (hitchcock, M., & king, V., & parnwell, M. 2010).

2.1. Sustianable tourism requirments (Livina, A., & Berzina, I. 2012)

Sustainable tourism decisions need to be long-term to allow communities to be able to anticipate and prevent problems and to be prepared for any risks that might threaten the safety of the site.

They need to include people from all categories and natures, whether city residents, tourists, or employees including all ranges of interest and activities on the site.

Ecosystem-based recognizing the effects of all the actions and activities in the short and long run.

Integrated, identifying the impacts of actions on other sectors regions, and communities.

Aware of the causes and consequences of the problems that residents seek to solve.

2.2. Principles of sustainable tourism

Sustainable tourism includes some key elements and principles that are put together to ensure effective sustainable management of the site, and ensure that tourism is positively affecting the site by increasing its outputs, outcomes and benefiting all city residents, stakeholders, and employees. Some of these elements are (Jamieson, W., & Noble, A.2000):

Tourism should be initiated with the help of broad-based community inputs and the community should maintain control of tourism development.

Tourism should enhance and increase employment opportunities and form a linkage with the local businesses.

A code of practice should be established for tourism at all levels: national, regional, and local based on internationally acceptable standards.

Tourism and its operations should follow a set of guidelines while monitoring the cumulative impacts and limiting the amount of acceptable change.

Ensuring all visitors experience a high-quality touristic experience.

Ensuring that tourism does not negatively affect the lives and daily activities of city residents.

Development to ensure that productivity can be sustained over the long term for future generations.

Minimizing the impact of tourism activity on the environment in order to acquire ecological sustainability.

Minimizing the negative impact of tourism activity on the culture/traditions/customs of the local communities so as to obtain cultural sustainability.

Ensuring the maximization of economic benefits to the local population resulting from the development of tourism.

2.3. Sustainable tourism plan

Sustainable tourism plans of cultural sites include some key elements that are put together to ensure the success of the plan. Some of these elements are (Jamieson, W., & Noble, A.2000):

An analysis of the area's needs, whether social, economic, ecological or cultural.

An analysis of an area's tourism assets and the constraints on future tourism development.

A discussion of how tourism could be used as a factor of escalation for social, economic, ecological and cultural regeneration.

A measurement of the rate of participation of the local communities both in ongoing processes and planmaking.

Analysis of the visitor capacities, the suitable development for each area, and decisions on the accessibility of each area.

3. Markets and Traditional Commercial Streets

Historic markets are considered one of the most important places among historical cities; they act as a vital historic and cultural image of the city, with their different forms, functions, and patterns. Markets present multiple significant roots of societies; culturally, socio-economically, and physically. They are considered as focal valuable areas in old cities where history and culture are well established.

There is no difference between the Commercial Street of any city and the old marketplace since the commercial Kasbah in an Arab city often takes linear form and was also called the market. The Commercial



Fig 4. Shows Vernacular markets and traditional products (researcher, 2021).

Street is a road or corridor lined with shops providing a range of options, business, shopping, and services, which attract tourists and offer entertainment by the vitality of its commercial activities (Embaby, M. 2014).

There are three types of markets, each type of them has a special character and outstanding identity. These markets have a special urban character which can promote the diversity value of heritage types and enhance the cultural significance of the historic cities, namely:

Historic markets of craftsmanship: Most Arab cities are famous for craftsmanship markets which characterized the old Islamic capitals. In the center of these areas are the great economic activities, these markets' values lie in the promotion of industrial and economic role of Arab civilization over the world, referring directly to the political vitality, increasing economic benefits, and meeting the needs of people. The urban pattern of the historic markets of craftsmanship is widely famous with multi types of architectural buildings that reflect and match with the crafts function and needs. There were three patterns (Al-Sheikh, 2014);

The open courts pattern "Wekala": Shops are attached together at the ground level and workers and craftsmen rent the upper level. This type of pattern is famous for respecting privacy of both craftsmen and local residents. The linear pattern "Kasaba": Shops are aligned on either side of the main streets or open-ended wide secondary streets. The main character in this pattern is the importance and effects in the urban tissue and visual character of Islamic cities.

The caesarean pattern "Sakaef": This type is settled in the city center and consists of rows of shops aligned narrowly and connected by shaded streets.

Historic commercial markets: This type of markets returns to the Greek and Roman city centers, which is characterized by connected shops, paths with colonnade, wide social spaces, and squared or circular patterns. (Hammad, M.1995) (Sayed, A.1997).

Historic vernacular markets: These markets are opened or covered sites at the city centers or edges, where commodity trading and heritage products, agricultural and craft folk, aromatic plants, etc. They consist of two groups of shops facing each other and separated by a covered passage. (SCTA. 2010).

3.1. Urban formation of traditional markets

The general composition of markets or commercial streets is a set of parallel module cells of shops that forms a central void in which visitors walkthrough. Linear markets are located on the main streets of the city and take the shape of the street. This pattern of market formation is divided into the following patterns (Mehanna, W.A.E.-H., & Mehanna, W.A.E.-H.2019) (Ministry of Municipal and Rural Affairs.2006):

Pedestrian commercial streets have paths for pedestrians only for their safety. Such streets are usually located in historical city centers and are usually shaded by shading devices or other elements.

Pedestrian and automated traffic streets have paths that combine both pedestrians and vehicles either at restricted times of at all times. These paths should be designed to prioritize pedestrian movement by increasing the size of pedestrian space ,also it should calm the movement of cars by decreasing the size of vehicle roads and preventing car parking on sides of the road.

Commercial streets for pedestrians and transport are intended for pedestrians and public transport (buses, Metro, etc.) and are closed to private vehicles. Car parking is not allowed on the side of streets but provided at a distance. Pedestrian paths should be increased and complementary elements should be added to both the market and pedestrian traffic. These types of streets appear in city centers and may use bridges and tunnels for cars.

Ramified markets are subdivided into linear markets characterized by a specific activity and branched from it, ensuring that important commercial routes that make up the market lead to this point.

Aggregated markets are commercial markets grouped around urban space. The Pedestrian consumer movement is encouraged including transaction spaces.

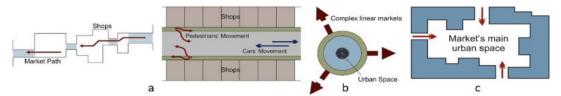


Fig 5: Shows the different patterns of market formation (Aggregated Markets- Ramified Markets- Linear Markets)

3.2. Market's urban patterns

The three types of historic markets have a distinctive urban character which can enhance the cultural significance of the historic cities, plus it will improve the heritage diversity worth. The main urban patterns of these three types of markets are (SCTA. 2010):

Extended bazaar pattern: The shops are facing each other on either side of a covered passage, this bazaar pattern is famous for its architectural harmony and the types of heritage goods it offers. This pattern is the most relating to the city's urban tissue.

Open yard pattern: The shops are made of wooden structures or tents that are isolated from each other around an open yard which forms the market center and activity forum.

Ruler pattern: The shops are attached together and straight aligned, facing a square for the commercial activities. This pattern is often located in the edge of the cities and specialized in the wholesale trading.







Fig 6. Shows the different patterns of market patterns (Extended bazaar -Open yard- Ruler pattern). (Embaby, M. 2014)

3.3. Importance of historic markets

The historic commercial markets are the structural evidence of the city's heritage, having historical value and an architectural and urban character, compatible with all the environmental features that people require.

Commercial activity is a vital part of a range of activities that form the basic life of societies and reflect their culture and values. The importance of these markets depends on (Embaby, M. 2014) (Youssef, A. S., & Soliman, I. N., 2014):

Aesthetic value: Historic markets have intentional aesthetic appeal because of their picturesque qualities; apparent in their architectural forms, offered goods, physical comfort, harmony of visual image and colors, solid and void, proportions, and their distinctive character locally and regionally.

Value for architectural diversity: Each type of historic market provides a unique powerful character, their architectural character results from the strong visual image which combines both individuality and personality through the unity of internal spaces and the harmony with the urban context. The beauty and importance of these markets is apparent in their architectural style and unique urban scene.

Value for environmental diversity: Historic markets can have scales smaller than surrounding architectural forms providing this environmental diversity through this scale contrast and the use of natural construction materials, natural ventilation and lighting, and shading types.

Value for functional diversity: Markets have different functions resulting from different types of spaces in buildings of varying ages, which enables a mix of uses in an urban context. As a result the functional diversity of markets result from the diversity of their surroundings either the market or the city.

Resource value: Historic markets have their resource value in the tangible and intangible heritage contents.

Value for continuity of cultural memory: Historic markets contribute in protecting and representing culture through its visual image, offered goods and urban pattern.

Economic and Commercial value: Historic markets also contribute in the economic growth of cities through increasing the outputs and outcomes of the city.

3.4. Criteria for determining market type

The following table is showing the major urban characters and values which will determine the market type, these characters sorted between (craftsmanship market – commercial market- vernacular market):

Table 1.the criteria	for determining	g market's type	(Embaby, M. 2014).

Urban character & values	Historic market of craftsmanship	Historic commercial market	Historic Vernacular market		
Location Inside historic cities		Historic city centers	Historic city edges, centers		
Uses & activities	Industrial, commercial, social	Commercial, recreational	commercial		
Architectural elements & streetscape	Authenticity of historic elements; gates, buildings, materials, styles structures orders	Historic buildings, orders, sheds, colors landmarks, modern development	Temporary, light structures, sheds, entrances, colors		
Sense of place "identity"	Strong cultural image	Commercial-cultural image	Commercial image		
Visual character	Strong harmony with the old shops and crafts	Moderate harmony with new shops style & goods	Harmony with the same good types		
Urban tissue	Spontaneous, irregular, small private spaces	Regular pattern, wide squares, private paths	Wide yards, spaces and streets		
Community needs	Cultural and socio-economic needs				
Aesthetic value	Based on visual harmony, architectu	aral order, and historic elements	Based on simplicity		
Architectural value	Each type presents a historic archite	ctural style in markets & commerci	al buildings		
Environmental value	Human scale & environmental treatments	Mixed of human and monumenta treatments	al scale & limited environmental		
Functional value	Industrial, commercial, social	Commercial, recreational	commercial		
Resource value	ue Strong human & man-made resources				
Cultural value	Heritage crafts and buildings	dings Heritage buildings Heritage goods			
Economic value	Industrial, commercial, and touristic development	Commercial and touristic development			

3.5. Rehabilitation principles of historic markets

The concept of urban rehabilitation has been emerged, which means determination of some policies to the historic commercial streets and markets such as; creative use and re-use of older parts, structures are repaired and elevations are modernized, to facilitate their continued use, especially as shops and warehouses. This often includes upgrading of infrastructure services, but on a modest scale, allowing the preservation of the existing urban pattern and fabric. Where necessary, some change of use may be incorporated, but on a small scale. The main aspects related to rehabilitation policies are (Embaby, M. 2014):

Conservation of the built heritage and historic crafts and the revival of unique urban fabric, structures and skills.

Promoting sustainable investments and increasing employment opportunities.

Improving the quality of life of local residents.

Revitalization of the historic image, memory, and social value of the market. Represent the market as a showcase of traditional architecture and local heritage.

Conservation of the market heritage resources and values, promote their role in the economic and touristic development.

Re-planning the market with promoting the traditional architecture and enriching the visual image and cultural values.

4. Criteria for Managing Heritage in the Context of Sustainable Tourism

The following table is showing the main three criteria and its relation to the elements, by explaining it further:

Table 2.the criteria for managing heritage corresponding to the sustainable tourism (researcher, 2021).

Criteria	Elements	
	Diversity of land uses	- Commercial - Social - Entertainment
	Distribution of job activities to suit all age groups	- Elderly - Children
Economic And Urban	Encouraging sustainable investments and increasing job opportunities	Providing new commercial places Take advantage of the possibilities available on the site that increase job opportunities.
	Preserving commercial heritage resources	Preserving domestic products Providing domestic product production
	Infrastructure rehabilitation	- Infrastructure rehabilitation
	Urban structures repair	- Re-updating heights
Ec	Re-use of old parts	- Re-use of all discarded spaces, places and buildings
	Risk & disaster preparedness	Providing appropriate fire regimes Providing rain and flood drainage network
	Strategically marketing for activities	- Providing visual, audible and readable means that work on marketing local products
nt	Availability of green areas	The presence of green areas The availability of maintenance elements for green spaces
nme	Respecting local communities	- Preserving the city's identity
ıvirc	Respecting the aesthetic value	- Preserving traditional aesthetics
and Cultural Environment	Revitalizing the historical image	Encouraging the spread and improvement of the historical image
d Cult	Re-planning in the traditional historical framework	- Use of historical items and elements
	Providing climate protection elements	Providing passage coverings and shading Providing climate soothing elements
The Natural	Integration of the heritage and cultural plan with the government plan	- The city adopts the development plan within the framework of heritage preservation
The	Respect the daily activities of the population	- Avoiding negatively affecting local residents residing in the area
ial	Respect cultural value	- Avoid influencing the local cultural environment
Social	Preserving traditional crafts	- Providing places to sell traditional crafts products

Meet the needs of different type	es of users	- Appropriate development that fits all types of users
Community and qualitative par	rticipation	- Presenting development proposals to the local community
Respecting local communiticultural sustainability	ies to reach	- Respecting customs and traditions
Social risk analysis		- Respect the privacy of communities
Improving the quality of residents	life for local	- Giving attention to areas of residential population surrounding the areas of development
Preserving the cultural memor	y	- Providing elements of cultural identity

5. Field Study (The historical Center of Aswan City)

5.1. introduction

An important area was chosen in the center of the historic city of Aswan in Egypt, which is one of the most important cities in southern Egypt located on the eastern shore of the Nile and is Egypt's southern gate. Its population is 1,480,284 people, and it includes the most important tourist attractions such as the Temple of Philae, Elephantine Island, and the cemeteries of the Nobles, the Temple of Abu Simbel, the Monastery of St. Simeon, the Unfinished Obelisk, the Island of Agilkia and Amon Island. This research study is concerned with the area of the Station Square, which faces Aswan's railway station as well as the old tourist market and is

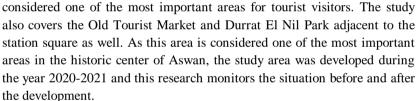




Fig 7. Shows the three places of Field Study (researcher, 2021)

5.2. Urban Studies for Selected Areas

The Station Square: It is considered the first urban interface with which any tourist or visitor of Aswan sees first through the railway, and therefore it greatly effects the mental image of the visitors. The station square is one of the most influential part of their evidentiary impressions of that ancient city.

The Old Tourist Market: The tourist market axis is one of the important landmarks in the city of Aswan, which has a large traffic volume of visitors. Its importance appears from its quality and how near it is to Aswan's railway station, as it is considered a first choice for all visitors and the travellers to the city.




Fig 8. Shows the selected areas (researcher, 2021)

Durrat Al Nil Park: It faces directly the governorate building. It has two views; the Nile, and the station square, so its importance comes from its location. Most visitors of Aswan like to visit this park as it is near from the Nile.

5.3. Studying the Current Situation

5.3.1. The Current Situation Study

Through the field study of the station square, some problems were identified, which will be listed as follows: Table 3.the station square' field study (researcher, 2021).



5.3.2. The Old Tourist Market

Through the field study of the Old Tourist Market, some problems were identified, which will be listed as follows:

Table 4.the Old Tourist Market' field study (researcher, 2021).

 The lack of good architectural and urban treatment for entrances. There is no unified character for storefronts. 	A CONTRACTOR OF THE PARTY OF TH	
3. Randomness of storefront banners.4. Visual and psychological disturbance and for upper levels within the market axis.		
5. Overlapping of car and pedestrian roads at main intersections.6. The spread of street vendors on the market axis.7. The lack of recreational activities.		
8. The absence of grouping and seating spaces for buyers and users in the market.9. Shopkeepers exhibit their goods on the market axis.		

5.3.3. Durrat Al Nil Park

Through the field study of Durrat Al Nil Park, some problems were identified, which will be listed as follows: Table 5.Durrat Al Nil Park 'field study (researcher, 2021).

 Many traffic intersections between pedestrian paths and vehicles. The lack of designated parking spaces. 		
3. The randomness of urban planning, where buildings are not directed to the most important local view, which is the governorate building.		
Wasting space and not making good use of it.		
Landscape randomness such as in palms and trees.		

5.4. Development Proposals

5.4.1. Station Square Development

A set of design decisions have been taken to develop beautify and raise the efficiency of the Station Square area, which will be listed as follows:

A visual study of the urban perimeter of the station square. As a result, the work is done to remove visual distortions and restore its formulation using some traditional elements and adding arcades that include commercial and entertainment areas inside and above them.

Paying attention to the distinctive visual mark in the square through visual initialization for it through hardscape and soft scape elements.

Preparing the visual entry of people coming from the

Touter bus vailing area

Commercial and

Intertainment steales

A veloming square to welcome polarition

Velicles Roafs

Fig 9. Shows the set of design decisions to upgrade the square (researcher, 2021)

Nile side road, by adding some elements like arcades that stresses the coaxial and direction of the station.

Creating gathering places in the square for visitors and providing shaded seating areas along the square.

Solve the traffic intersections between pedestrian and vehicle paths found in the square, by diverting the movement of cars around the square and emptying the main square for pedestrians only.

Re-planning planning the roads in the square area and its surroundings, where parking spaces for tourist buses were provided in front of the station.

the facades of buildings overlooking the square by trying to unify the character and remove the visual distortions in it, such as protrusions of shops and cafeterias.

Using the size of the large square and its distinguished location in creating distinct spatial urban solutions on both sides of the field that are used as investment areas (historical Arcades), cafeterias and restaurants that feature a visual view of the square field as well as the Nile.



Fig 10. Shows the design features used in the station square (researcher, 2021).

Fig 11. Shows the traffic intersections in the station square (researcher, 2021)



A Sketch showing the path of the main square and the investment arcades on either sides of it.



A Sketch showing the central fountain in the middle of the square and the seating areas around



General site layout of the Station Square



A perspective shot showing the Station Square.

Fig 12. Shows the different prespectives and details in the station square (researcher, 2021)

5.4.2. The Old Tourist Market Development

A set of design decisions have been taken to develop, beautify and raise the efficiency of the Station Square area, which will be listed as follows:

The market starts from the Station Square, and the main gate of the market is placed directly on the square.

Transforming the street linking the beginning of the Old Tourist Market and the Station square into a pedestrian area only

Creating nodes in places that allows and provides open areas to set in.

Working on creating intersections between pedestrian and vehicle paths by relieving the pressure of the movement of vehicles and through the development of a traffic plan that reduces the pressure on the roads that cross the axis of the market

Putting speed bumps in places of intersections between

pedestrian and vehicle paths to help calm the traffic of vehicles.

Repairing the tiles in the entire market through the use of granite and basalt.



Fig 13. Shows the details in The Old Tourist Market (researcher, 2021)



Fig 14. Shows the Gate feature of The Old Tourist Market (researcher, 2021).

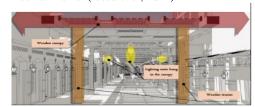


Fig 15. Shows the shading details in The Old Tourist Market (researcher, 2021)

Refiguring the character of storefronts so they can be standardized by using traditional elements conveying the history of the city of Aswan.

Placing signs bearing the names of the stores, as it the most important part of the storefront.

The spaces between stores must be clear.

Studying the storage of each store according to its type.

Covering the tourist walkway with a canopy of wood that is held up on wooden trusses separated from the construction work of neighboring buildings.

Studying the shading during the period of sunrise.

using water sprinklers that humidify the air.



A perspective shot showing the entrance to the tourist market axis



A perspective shot showing the railway fence



A perspective shot showing the entrance gate to Old tourist market from the station square

Fig 16. Shows the street shading details in The Old Tourist Market (researcher, 2021).

5.4.3. Durrat Al Nil Park Development

A set of design decisions have been taken to develop, beautify and raise the efficiency of the Station Square area, which will be listed as follows:

Giving a symbolic significance to it as a memorial space in front of the governorate building.

The philosophical idea was based on the symbolism of the Nile River represented in the circular square that has statues of the most important figures in Egypt, such as leader Gamal Abdel Nasser, leader Anwar El Sadat, the current leader El Sisi, and the most famed current scientists such as Dr. Magdi Yacoub

Emphasising on the perpendicual axis on the governorate building, which gives support to the enterance of the square from the Nile side road to the direct access of main entrance of the governorate building.

Providing car parking areas on both sides of the square.

Sufficient distribution of seating areas shaded by pergolas.

Sufficient distribution of green spaces.

5.5. Monitoring the reality after implementing the development proposals

In this part of the research, what has been implemented will be checked and measured through the criteria that have been reached in the theoretical part to find out the points of strength that have been reached and to know the

incomplete points and recommend applying them in other future plans. Depending on the previous, the criteria are tested through the theoretical study and formulated to become a method for preserving important areas in historical city within the framework of cultural heritage management and sustainable tourism.



Fig 17. Shows the prespective of Durrat Al Nil Park (researcher, 2021)



Fig18. Shows the shading in the station square (researcher, 2021)





Fig 19: Shows some details in the old Tourist Market (Researcher, 2021)

5.5.1. The Station Square

By observing the Station Square, the following have been noticed:

A welcoming gate are built facing visitors coming from the Nile road side.

The visual image of the current biosphere in the front of the square have been adjusted and adding arcades (shops and bazaars) with respect to the heritage style.

Car parking areas have been provided next to the station building.

Yards, seating spaces, nodes and a dancing fountain have been made.

5.5.2. The Old Tourist Market

By observing the Station Square, the following have been noticed:

A main gate exists to enter the tourist market, directly in the front of the Station Square.

The character of storefronts are unified to have a heritage connotation.

The tourist market has wooden shades.



Fig 20: shows some details in Durrat Al Nil Park.(Researcher, 2021)

Suitable lighting exists for the walkway of the tourist market..

Provide the appropriate lighting for the path of the tourist market.

Paving the market with Aswanite granite, which gives an indication of the local use of raw materials, that further emphasizes the identity of the city.

The air is humidified by using fans and water sprinklers.

The air temperature is humidified by fans and water sprinklers.

5.5.3. Durrat Al Nil Park

By observing the Station Square, the following have been noticed:

A circular waterway has been observed, which gives symbolic significance to the Nile.

A memorial martyrs' monuments have been observed with the names of the martyrs on it.

Arcade gates has been observed to emphasize the axially square entrance.

Making pergolas and seating spaces exist in the front of the waterway.

Making pergolas and seating spaces are equally distributed in the square, emphasizing on the square symmetry. car parking areas exist.

5.6. Reality measurement before and after implementing development proposals

In this part of the research, the measurement is made through the criteria that have been reached in the theoretical part; the criteria of managing cultural heritage in the context of sustainable tourism. This helps to figure if these criteria are really exist or not which helps to find the difference between before and after development proposals. Have these criteria conserved the value and the importance of these historical areas or not? As a result, the weakness points can be presented to have a general satisfied perspective depnding on the importance of these areas.

5.6.1. Reality measurement before implementing development proposals

The following table is showing the main three criteria application before implementing development in the three study areas:

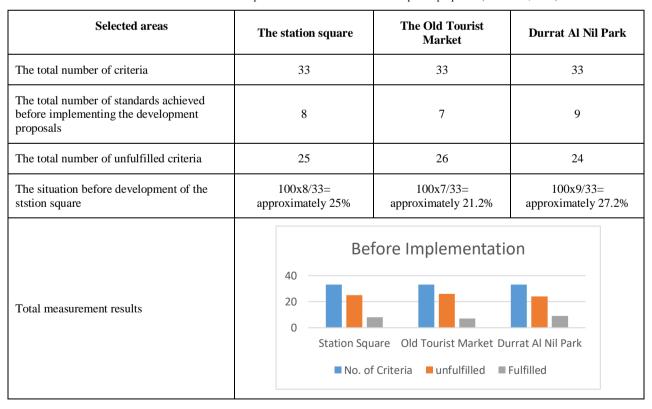
Table 6.measuiring the reality before implementing in the selected study area (researcher, 2021)

Criteria	Elements		Stat Squ		Tou	ld ırist rket		rat Al Park
			YES	NO	YES	NO	YES	NO
		- Commercial	~			~		~
	Diversity of land uses	- Social		*	>		~	
	211010Ng 01 mile abo	- Entertainment		*	~			~
	Distribution of job	- Elderly		*	*		*	
	activities to suit all age groups	- Children		~	~		~	
	Encouraging sustainable	- Providing new commercial places	~			~		~
U rban	investments and increasing job opportunities	- Take advantage of the possibilities available on the site that increase job opportunities.		~		~		~
l puv	Preserving commercial heritage resources	- Preserving domestic products		~		~		~
mic ≜	nernage resources	- Providing domestic product production	~			~		~
Economic And Urban	Infrastructure rehabilitation	- Infrastructure rehabilitation		~		~		~
	Urban structures repair	- Re-updating heights		~		~		~
	Re-use of old parts	- Re-use of all discarded spaces, places and buildings		~		~		~
	Risk & disaster preparedness	- Providing appropriate fire regimes		~		~		~
		- Providing rain and flood drainage network		~		~		~
	Strategically marketing for activities	Providing visual, audible and readable means that work on marketing local products		~		~		~
t.	Availability of green areas	- The presence of green areas		\	~		*	
nmen		- The availability of maintenance elements for green spaces		~		~		~
Invirc	Respecting local communities	- Preserving the city's identity		~	~			~
ural I	Respecting the aesthetic value	- Preserving traditional aesthetics		~		~		~
The Natural And Cultural Environment	Revitalizing the historical image	- Encouraging the spread and improvement of the historical image		~		~		~
atural A	Re-planning in the traditional historical framework	- Use of historical items and elements		~		~		~
he N	Providing climate protection elements	- Providing passage coverings and shading		~	~			~
T	-	- Providing climate soothing elements		~		~		~

	Integration of the heritage and cultural plan with the government plan	The city adopts the development plan within the framework of heritage preservation		~		~		~
	Respect the daily activities of the population	- Avoiding negatively affecting local residents residing in the area	*		*		~	
	Respect cultural value	- Avoid influencing the local cultural environment	~			~		~
	Preserving traditional crafts	- Providing places to sell traditional crafts products	~			~	~	
	Meet the needs of different types of users	- Appropriate development that fits all types of users	~			*		>
al	Community and qualitative participation	- Presenting development proposals to the local community		~		~		>
Social	Respecting local communities to reach cultural sustainability	- Respecting customs and traditions		~	~		~	
	Social risk analysis	- Respect the privacy of communities		~		~	>	
	Improving the quality of life for local residents	Giving attention to areas of residential population surrounding the areas of development		~		~		~
	Preserving the cultural memory	- Providing elements of cultural identity		~		~		~

The result of the previous table appears as in the following:

Table 7.the meaurement results of the preformed criteria before the development proposals (researcher, 2021).



5.6.2. Reality measurement after implementing development proposals

The following table is showing the main three criteria application after implementing development in the three study areas:

Table 8.measuiring the reality after implementing in the selected study area (researcher, 2021).

Criteria	Elements		Station Square		Old Tourist Market		Durrat Al Nil Park	
			YES	NO	YES	NO	YES	NO
		- Commercial		√	√			√
	Diversity of land uses	- Social	√		√		√	
		- Entertainment	√			✓	✓	
	Distribution of job activities to suit all age groups	- Elderly	✓		✓		√	
	to suit all age groups	- Children	✓			✓	√	
	Encouraging sustainable investments and increasing	- Providing new commercial places		√	✓			√
Economic And Urban	job opportunities	- Take advantage of the possibilities available on the site that increase job opportunities.	√		√		√	
And	Preserving commercial heritage resources	- Preserving domestic products		✓	✓			✓
omic .	neritage resources	- Providing domestic product production		√	✓			1
Econe	Infrastructure rehabilitation	- Infrastructure rehabilitation	√		✓		√	
	Urban structures repair	- Re-updating heights	✓		✓		✓	
	Re-use of old parts	- Re-use of all discarded spaces, places and buildings	✓		✓		✓	
	Risk & disaster preparedness	- Providing appropriate fire regimes	✓		✓		✓	
		- Providing rain and flood drainage network	√		✓		✓	
	Strategically marketing for activities	- Providing visual, audible and readable means that work on marketing local products	1			√	√	
	Availability of green areas	- The presence of green areas	✓			✓	✓	
ural		- The availability of maintenance elements for green spaces	1			√	✓	
Cult	Respecting local communities	- Preserving the city's identity	√		✓		✓	
And	Respecting the aesthetic value	- Preserving traditional aesthetics	√		√		√	
The Natural And Cultural Environment	Revitalizing the historical image	- Encouraging the spread and improvement of the historical image	√		✓		√	
The N	Re-planning in the traditional historical framework	- Use of historical items and elements	1		√		√	
	Providing climate protection	- Providing passage coverings and shading	√		√		✓	

	elements	- Providing climate soothing elements		√	✓			✓
	Integration of the heritage and cultural plan with the government plan	- The city adopts the development plan within the framework of heritage preservation	√		√		√	
	Respect the daily activities of the population	- Avoiding negatively affecting local residents residing in the area	√			√	√	
	Respect cultural value	- Avoid influencing the local cultural environment	✓		✓		√	
	Preserving traditional crafts	- Providing places to sell traditional crafts products		✓	✓			✓
	Meet the needs of different types of users	- Appropriate development that fits all types of users	√			√	√	
	Community and qualitative participation	- Presenting development proposals to the local community	>		√		>	
Social	Respecting local communities to reach cultural sustainability	- Respecting customs and traditions	✓		√		✓	
	Social risk analysis	- Respect the privacy of communities	✓		√		√	
	Improving the quality of life for local residents	- Giving attention to areas of residential population surrounding the areas of development	✓			√		√
	Preserving the cultural memory	- Providing elements of cultural identity	√		√		√	

The result of the previous table appears as follows:

Table 9.the meaurement results of the preformed criteria after the development proposals (researcher, 2021).

Selected areas	The station square	The Old Tourist Market	Durrat Al Nil Park	
The total number of criteria	33	33	33	
The total number of standards achieved after implementing the development proposals	27	25	26	
The total number of unfulfilled criteria	6	8	7	
The situation after development of the ststion square	27/33= approximately 81%	25/33= approximately 75%	26/33= approximately 78%	
Total measurement results	40 20 Station Squa	cer Implementation		

5.7. General conclusions of the research study

1. By conducting the measurement process for the heritage areas before the development, which was based on the criteria derived from the theoretical study the following was noted:

The measured heritage areas (Station Square - Tourist Market - Durrat al-Nil Park) are dilapidated due to obtaining low percentages in terms of economic and urban standards such as (rehabilitation of infrastructure - repair of urban structures - reuse of old parts - lack of Risk Preparedness - etc.)

The inappropriateness of the visual image of the three areas because of obtaining low percentages in the measurement criteria of aesthetic values, the respect for the historical image and the preservation of the identity.

There is respect for craftsmanship, heritage and local products, as these elements are available in these areas prior to development.

Thus, it is really clear that these areas are not suitable, whether in urban, economic, social or cultural terms with the nature of this ancient historical city.

2. After conducting the measurement process for the three areas, after the development process, which was based on the criteria drawn from the theoretical study, the following was noted:

The success of the development process, as the measurements of the three regions obtained high rates after implementing the development proposals.

After implementing the development proposals and reaching a sustainable visual balance in the three areas (Al Mahatta Square - Old Tourist Market - Durrat Al Nil Park). Thus, it becomes clear that the development proposals serve the principles of cultural heritage management in the context of sustainable tourism.

5.8. Results

The cultural heritage management criteria have been found through the tourist sustainable and which have been proved. Where theses achieved criteria after the implementation have presented high rates (the field of the station 81% - the old tourist market 75% - the Durrat al-Nil Park 78%) and these criteria were based on covering the dimensions and axes of cultural heritage in the context of sustainable tourism and it is (economic and urban - the natural and cultural - social environment. All the previous can be presented in the following form:

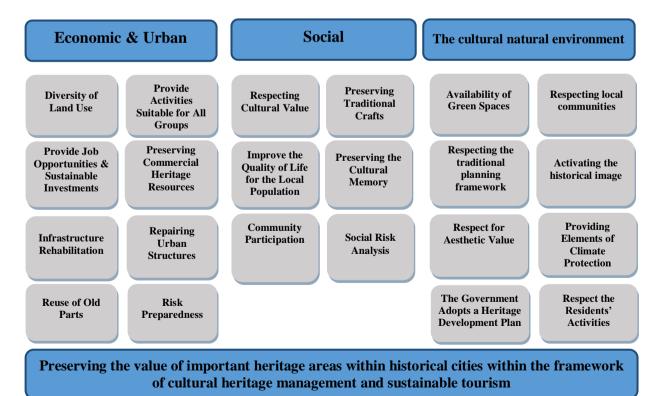


Fig 21. Shows the critera for value presrving within the framework of cultural heritage management & sustainable tourism(researcher, 2021)

5.9. Recommendations

The three areas are still in a need to overcome their weaknesses points, Such as:

Encouraging Encouraging sustainable investments and increasing job opportunities.

Providing visual, audible and readable means that work to market local products.

Encouraging the awareness among the residents of these areas to maintain development and focus on improving the quality of life for the local population.

Re-study the immediate biosphere in the three study areas, as a result of the difference between the areas that have been developed and their immediate vicinity.

The three areas are still in a need to more entertainment elements and providing areas for children, especially in the old tourist market.

References

- [1] Al-Sheikh, K. M. (2014). Aspects of environmental coexistence, Master thesis, Cairo University.
- [2] Bradshaw, E., Bryant, K., Cohen, T., Brereton, D., Kim, J., Gillespie, K., & Lilley, I. .(2011). Why cultural heritage matters A resour-ce guide for integrating cultural heritage management into communities work at Rio Tinto.
- [3] DECCW. (2010). Aboriginal cultural heritage consultation requirements for proponents. https://www.environment.nsw.gov.au/research-and-publications/publications-search/aboriginal-cultural-heritage-consultation-requirements-for-proponents-2010 (English web page). ISBN 978 1 74232 491 3
- [4] Dumbraveanu, D. (2007). Principles and practice of sustainable tourism planning. Human Geographies: Journal of Studies and Research in Human Geography
- [5] Embaby, M. (2014). Sustainable Urban Rehabilitation of Historic Markets: "Comparative Analysis". International Journal of Engineering Research & Technology (IJERT). Architecture Department, Faculty of Engineering, Fayoum University, Egypt. vol 03, Issue 04. ISSN: 2278-0181.
- [6] Hammad, M. (1995). City planning humanitarian along ages, General Egyptian organization of book, Cairo.
- [7] hitchcock, M., king, V., parnwell, M. (2010) .heritage tourism in southeast asia. NIAS Press.
- [8] Holden, A., 2005. Tourism Studies and the Social Sciences, Routledge, London.
- [9] IUCN. (2008). Management Planning for Natural World Heritage Properties. A Resource Manual for Practitioners. Gland, Switzerland, IUCN Programme on Protected Areas. http://cmsdata.iucn.org/downloads/whmanagement.pdf (English web page).
- [10] Jamieson, W., Noble, A.(2000). A manual for community tourism destination management. Funded by canadian international development agency.
- [11] Livina, A., Berzina, I. (2012). Sustainable tourism management principles and factors in large nature protected areas: case of Latvia. Conference: International conference 2ND Advances in Hospitality and Tourism Marketing&Management.At: Greece Corfu Island.
- [12] Mehanna, W.A.E.-H., Mehanna, W.A.E.-H., (2019). Urban renewal for traditional commercial streets at the historical centers of cities, Alexandria Engineering Journal, Volume 58, Issue 4, 2019, Pages 1127-1143, ISSN 1110-0168, https://doi.org/10.1016/j.aej.2019.09.015.
- [13] McKercher, Bob.(2003). Sustainable tourism development guiding principles for planning and management.
- [14] Ministry of Municipal and Rural Affairs. (2006). Guide to Planning popular markets, Ministry of Municipal and Rural Affairs, Riyadh, Saudi Arabia.
- [15] OEH. (2017). Declared Aboriginal Places: Guidelines for Developing Management Plans. ISBN 978-1-925753-00-4.
- [16] Saudi Commission for Tourism and Antiquities. (2010). The program of rehabilitation and development of the vernacular markets in K.S.A,Riyadh,.
- [17] Sayed, A. (1997). Urban Development of Cairo city; since its inception until now, Egyptian Lebanese House, Cairo

- [18] UNESCO, ICCROM, ICOMOS and IUCN. (2013). Managing Cultural World Heritage.Paris, UNESCO World Heritage Centre. (World Heritage Resource Manual.), https://whc.unesco.org/document/125839 (English web page), ISBN 978-92-3-001223-6.
- [19] UNWTO.2017.70/193.international year of sustainable tourism for development
- [20] Youssef, A. S., Soliman, I. N., (2014). Applying the concepts of sustainable urban development on the historic commercial areas A case study the Roxy in Heliopolis area, Seventh International Conference on Development and Environment in the Arab World, Center for Environmental Studies, Assiut University, Assuit, Egypt.